Florida Forever

2012



Northwest Florida Water Management District

Land Acquisition Work Plan

Program Development Series 2012-01

NORTHWEST FLORIDA WATER MANAGEMENT DISTRICT

Governing Board

George Roberts, Chair Panama City

Phillip McMillan, Vice Chair Blountstown

Joyce Estes, Secretary/Treasurer Eastpoint

> Peter Antonacci Tallahassee

> > Ralph Rish Port St. Joe

Stephanie Bloyd Panama City Beach

Nick Patronis Panama City Beach

Gus Andrews DeFuniak Springs

> Jerry Pate Pensacola

Douglas E. Barr, Executive Director February, 2012 For additional information, write, call or visit our web site:

> Northwest Florida Water Management District 81 Water Management Drive Havana, Florida 32333-4712 (850) 539-5999 www.nwfwmd.state.fl.us

Table of Contents

Introduction	1
Florida Forever Program	1
Summary of Acquisitions and Surplus Completed in 2011	2
Acquisition Planning	2
Approved Acquisition Areas	3
Note to Landowners and Less-Than-Fee Methods of Land Protection	4
DEP Florida Forever Priority List	4
Florida Forever Goals and Numeric Performance Measures	4
Land Acquisition Projects 2012 Proposed Land Acquisition Areas 2012 Proposed Land Acquisition Areas (West Region) Perdido River and Bay Basin Southwest Escambia County Ecosystem Escambia River Basin Garcon Point Ecosystem Blackwater River Basin Yellow/Shoal River Basin 2012 Proposed Land Acquisition Areas (Central Region) Lafayette Creek Choctawhatchee River/Holmes Creek Basin West Bay Buffer Econfina Creek Sandy Creek Basin 2012 Proposed Land Acquisition Areas (East Region) Chipola River Basin Apalachicola Bay/St. Vincent Sound Buffer Upper Apalachicola River Basin Ochlockonee River Basin St. Marks/Wakulla Rivers	6 7 8 9 10 11 12 13 14 15 16 17 18 19 20 21 22 23 24 25 26
Implementation of 2010-2011 Work Plan Table 1: Restoration, Enhancement and Maintenance Table 2: Access and Recreation Management Table 3: Projected Funding, Staffing and Resource Management for FY 2011-2012	27 31 32 33

Appendix DEP Florida Forever Priority List

Introduction

Section 373.199(7), F.S. requires the Northwest Florida Water Management District (District) to update annually the Florida Forever Work Plan. To date, this is the tenth annual update of the 2001 Florida Forever Work Plan. Since 2006 this plan has been presented as a separate chapter in the Consolidated Annual Report as required by Section 373.036(7), F.S. This plan contains information on projects eligible to receive funding under the Florida Forever Act and also reports on land management activities, lands surplused and the progress of funding, staffing and resource management of projects for which the District is responsible.

Florida Forever Program

In 1999, the Florida Legislature passed the Florida Forever Act (Section 259.105, F.S.) which has continued the state's long-term commitment to environmental land acquisition, restoration of degraded natural areas, and high-quality outdoor recreation opportunities. The Florida Forever Program authorized issuance of up to \$300 million annually in bonds over a ten-year period to several state agencies and the five water management districts (WMDs). In 2008, the Florida Legislature reauthorized the Florida Forever Act for an additional ten years, to 2018. As part of the reauthorization, the water management districts allocation was reduced from \$105 million annually to \$90 million annually (see table below). The Legislature has not fully funded Florida Forever since 2009.

Annual WMD Funding Distribution of Florida Forever Funds

Water Management District	Percent to Each	Allocation
	WMD	
South Florida	35.0%	\$31,500,000
Southwest Florida	25.0%	\$22,500,000
St. Johns River	25.0%	\$22,500,000
Suwannee River	7.5%	\$6,750,000
Northwest Florida	7.5%	\$6,750,000

While previous programs focused almost exclusively on the acquisition of environmentally sensitive lands, the Florida Forever program is somewhat different in that it authorizes the use of up to half of the program funding for certain types of capital improvement projects. Eligible uses of these funds include water resource development, stormwater management projects, water body restoration, recreation facilities, public access improvements, and removing invasive plants, among others. The remaining fifty percent must be spent on land acquisition.

Since the inception of the District's land acquisition program, the goal has been to bring as much floodplain as possible of our major rivers and creeks under public ownership and protection. The Florida Forever Land Acquisition Program continues to increase the acres of wetland, floodplain and aquifer recharge areas acquired by the District. To date, over 224,775 acres have been protected for water resource purposes through the land acquisition efforts of the District either in fee simple or through conservation easements. A summary of the acquisitions and surplus completed by the District in 2011 is provided below.

Summary of Acquisitions and Surplusing Completed in 2011

Property	Date Purchased	Acres	Cost	Funding Source(s)	Water Management Area							
	Fee Simple Acquisitions											
				Florida Forever								
Neal	05/19/11	1,316.70	\$3,565,426.09	and General Fund	Apalachicola River							
Panhandle	07/15/11	61.46	\$121,644.09	District Reserves	Econfina Creek							
	SUB-TOTAL	1,378.16	\$3,687,070.18									
		Less-T	Than-Fee Acquisiti	ions								
M.C. Davis	03/17/11	1,095.3	\$1,642,950.00	DOD Funds	Choctawhatchee River							
	SUB-TOTAL	1,095.3	\$1,642,950.00									
	GRAND TOTAL	2,475.46	\$5,330,020.18									

Acquisition Planning

The District employs a watershed approach to select and prioritize the important water resource and natural systems within the major river basins of northwest Florida. Primary among the considerations in this process are how specific floodplain or buffer areas help satisfy the District's water resources and natural system protection objectives, the availability of funds, the seller's willingness, how different areas fit into the District's land management scheme, as well as the size, accessibility and overall condition of each property. Recommendations from interest groups, landowners, local governments, agency representatives and other interested parties are always welcome and are given full consideration in the acquisition process.

Subject to receiving funding for Florida Forever, the District's acquisition efforts this year will focus on the purchase of inholdings and additions to the existing water management areas (WMAs) as well as Conservation Easements in each of the existing WMA's. Existing WMAs include the Perdido River, Escambia River, Blackwater River, Yellow River, Garcon Point, Choctawhatchee River/Holmes Creek, Econfina Creek, Chipola River, and Apalachicola River. All of these WMAs will be high priority areas for the acquisition of additions and inholdings. Acquisition efforts will be directed toward acquiring those properties which the District adjoins on one, two or three sides (additions) or those parcels which the District surrounds on all sides (inholdings).

In developing the annual update to the District's Florida Forever Five Year Land Acquisition Work Plan, District staff shall review Florida Forever projects proposed by DEP, Division of State Lands, to minimize redundancy and to facilitate an efficient and mutually supportive joint land acquisition effort. District staff shall continue to coordinate the Land Acquisition Five Year Plan with the District's FDOT regional mitigation plan developed under section 373.4137 F.S. to ensure the greatest possible cumulative benefit for water resources, wetland functions, and public benefits.

Approved Acquisition Areas

The approved acquisition areas listed below are not presented on a priority basis. For each of these water bodies, it is desirable to acquire both the floodplain and a natural buffer zone to provide further water resource protection.

Rivers & Creeks	Rivers and Creeks	Springs	Lakes & Ponds	Other Ecosystems,
Originating	Originating Outside			Basins and
In Florida	Florida			Buffers
Wakulla River	Apalachicola River	St. Marks River near	Lake Jackson	Southwest Escambia County
		Natural Bridge		Ecosystem
St. Marks River	Lower Apalachicola	Spring Lake/ Spring	Sand Hill Lakes	Garcon Point Ecosystem
	River Wetland	Group Area		
Econfina Creek and oth	Chipola River	Waddell Springs		West Bay Buffer
Tributaries of Deer Point				
Lafayette Creek	Choctawhatchee River	Bosel Springs		Sandy Creek Basin
	including Holmes Creek			
	Escambia River	Hays Springs		Apalachicola Bay/
				St. Vincent Sound Buffer
	Blackwater River	Gainer Springs		
	including Juniper, Big			
	Coldwater and			
	Coldwater creeks			
	Ochlockonee River and			
	its major tributaries			
	Yellow and Shoal			
	Rivers			
	Perdido River and Bay			

Groundwater Recharge Areas	Donated Lands
Such lands may be designated by the District as Recharge Areas for	1 7 1
the Floridan, Sand-and-Gravel and other important aquifers.	areas if those lands are necessary for water management, water supply
	and the conservation and protection of land and water resources.

Exchange Lands

The District may exchange lands it has acquired under the Florida Forever program for other lands that qualify for acquisition under the program. In an exchange, the District's Governing Board establishes the terms and conditions it considers necessary to equalize values of the exchange properties. In all such exchanges, the District's goal will be to ensure that is no net loss of wetland protection and that there is a net positive environmental benefit.

Mitigation Acquisitions

Under Florida law, unavoidable losses of natural wetlands or wetland functions require "mitigation" either through the acquisition or the restoration of other nearby wetlands. The District is often the recipient of such lands in the form of donations, and also serves as the mitigation agent for the Florida Department of Transportation. Whenever possible, the District attempts to acquire mitigation lands contiguous to its existing ownership, but since proximity to the original wetland impact is often paramount, the District at times must acquire or manage isolated tracts.

Note to Landowners

It is important to note that the District's land acquisition process only involves willing sellers and is usually opportunity driven in that landowners initiate the process by offering parcels for sale.

This plan includes a number of areas the District has identified for purchase, subject to available funding and especially the presence of willing sellers. If your property is included in any of our acquisition areas or maps and you do not desire to sell your land to the District, Florida Statutes require the District to remove your property from the acquisition plan at the earliest opportunity. Please contact the Division of Land Management and Acquisition at (850) 539-5999 at any time if you wish to remove your property from possible purchase consideration. The District will maintain a list of such requests and annually adjust its acquisition plan accordingly.

Note on Less-Than-Fee Methods of Land Protection

Florida's commitment to acquire the lands needed to permanently protect local water and environmental resources has resulted in the most successful program in the United States. However, there is not, and probably never will be, sufficient public funding available to acquire outright all the important water resource lands that need protection. Accordingly, the Florida Legislature has directed the state's water management districts to expend part of their land acquisition funding to purchase eligible properties using alternatives to "fee simple" acquisition. Under this scenario, the District buys a significant portion of the property rights the seller owns. In "less-than-fee" purchases, the District would attempt to acquire only those rights in property, i.e. development and land use conversion rights, that are needed to accomplish specific water resource and environmental protection goals.

Such less-than-fee methods can clearly provide a number of public benefits. One is that acquisition funding can be conserved, thereby enabling the protection of more land with limited funds. The property also continues in private ownership and thus remains on local property tax rolls. Moreover, the District does not incur the long-term costs of land management since the property's management and maintenance remains the landowner's responsibility. Not all properties are suitable nor are all landowners agreeable to less-than-fee acquisition, but the benefits make these kinds of transactions an attractive supplement to the District' usual fee simple land purchases.

DEP Florida Forever Priority List

The DEP Florida Forever Priority List is contained in the Appendix. This list was approved by the Acquisition and Restoration Council in December 2011.

Florida Forever Goals and Numeric Performance Measures

As outlined in Chapter 18-24, F.A.C., the District is required to report on the goals and measures for lands to be acquired under the Florida Forever program. The following page summarizes the goals and measures applicable to Northwest Florida Water Management District.

Florida Forever Goals and Numeric Performance Measures

Reported as of October 1, 2011

Rule No.

(2)(d)1. For proposed acquisitions, see Section 5.1, (Florida Forever) Land Acquisition Five-Year Work Plan in the Consolidated Annual Report.

Acquisitions of lakes, wetlands, and floodplain areas to date = 187,112 Total acres

14,887 Florida Forever acres 368 Acres acquired FY 2010/2011

(2)(d)2.Acquisitions for water resource development to date = 41,606 Total acres (incl. fee and l-t-f) 3,663 Florida Forever acres (incl. fee and l-t-f)

(3)(a)2. Refer to Section 5.2, (Florida Forever) Capital Improvement Work Plan of the Consolidated Annual Report for funded capital improvements identified in SWIM, stormwater, or restoration plans.

(3)(a)3. NWFWMD lands to be treated for upland invasive, exotic plants = <100 acres

Due to funding limitations, the District has not conducted surveys to identify the spatial distribution of invasive exotic plant infestation on District lands. It is known that invasive plant problems exist at varying levels on some District lands, and staff treat with herbicide as needed.

(3)(b) New water to be made available through Florida Forever funding for water resource development - Major water resource development accomplishment provided by additions to Econfina Creek Water Management Area. Additionally, Florida Forever funding contributed to the construction of a 750,000 gallon reuse storage facility for the City of Freeport to serve a 0.6 MGD reuse water service area. Funding for water supply development, including construction of water reuse facilities, is primarily provided through the Water Protection and Sustainability Program Trust Fund, NWFWMD General Fund, and local funding. See the NWFWMD Water Resource Development Work Program report and Chapter 4, Water Supply, of the Consolidated Annual Report.

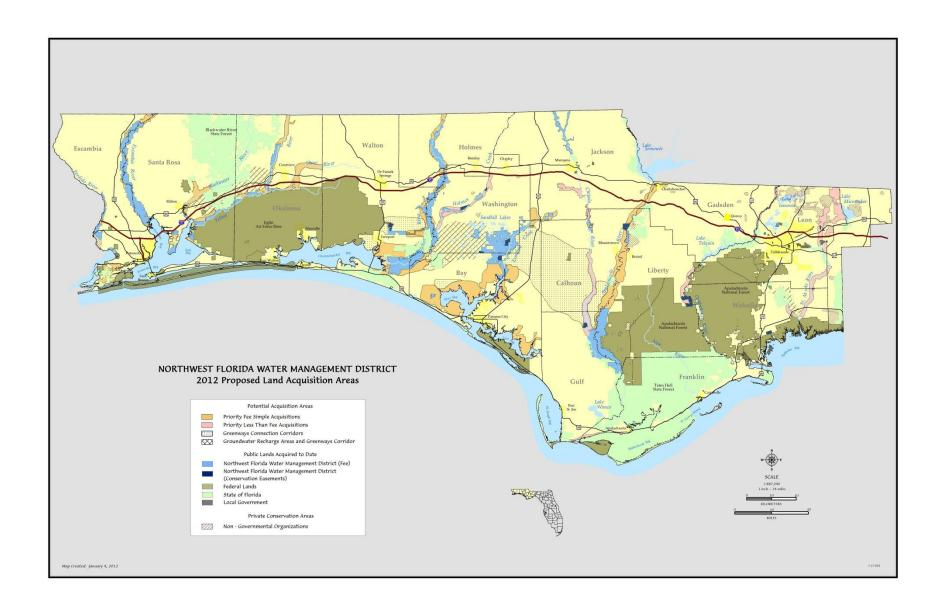
(4)(a)1. All NWFWMD lands are in need of and are undergoing management by the District.

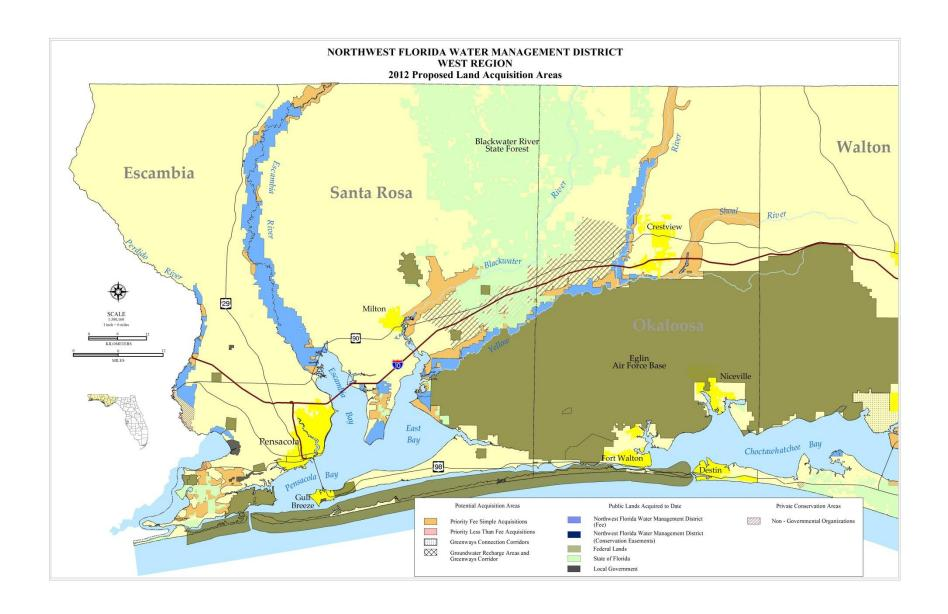
In need of restoration = 17,755 acres Undergoing restoration = 873 acres Restoration completed = 16,999 acres Restoration maintenance = 16,999 acres

- (4)(a)3. Refer to Section 5.2, (Florida Forever) Capital Improvement Work Plan of the Consolidated Annual Report for capital improvements identified in SWIM, stormwater, or restoration plans.
- (4)(a)6. NWFWMD lands under upland invasive, exotic plant maintenance control = <1,000 acres
- (4)(b) Refer to Section 4.1, Five-Year Water Resource Development Work Program: FY 2011-2012 of the Consolidated Annual Report for quantity of new water made available through regional water supply plans.
 (4)(c) See Section 5.1, (Florida Forever) Land Acquisition Work Plan (Table 2) of the Consolidated Annual Report for resource-based recreation facilities by type.

Land Acquisition Projects

The Florida Forever Act, in particular Section 373.199(s) F.S., identifies information that must be included for each Florida Forever Project. Some of the required information is relatively general and applicable to all projects. To reduce the redundancies of this plan, general information is provided separately as part of the District's Five Year Plan for the Florida Forever Program. Specific land acquisition projects are individually identified and detailed information specific to the project is provided in the following pages.





Perdido River and Bay Basin

The Perdido River serves as the state line, separating Florida from Alabama. The Perdido has been designated an Outstanding Florida Water and Special Water system, a canoe trail, and a recreation area. The upper part of the river is a shifting sand river system, which are unique to portions of Northwest Florida, south Alabama, southern Mississippi and extreme eastern Louisiana, while the lower end of the river is characteristic of a black water stream. Currently the District owns 6,257 acres in fee and 4 acres in less-than-fee between the Perdido River and Bay.

The project area is mostly undeveloped and contains a diverse list of species. Acquisition of any floodplain area along the Perdido River, whether in fee or less than fee, will significantly protect the water resources of the area as well as enhance water quality protection efforts for the Perdido Bay system.

Priority purchases will be concentrated on parcels adjacent to existing District lands along the river, around the river mouth and designated tributaries.

The Perdido Bay is an estuarine system which receives fresh water from the Perdido River. Subsidiary embayments within the Perdido Bay estuary include Tarkiln Bay, Arnica Bay, Wolf Bay, Bayou La Launch and Bayou St. John. Perdido Key separates Perdido, Tarkiln, and Arnica bays, Bayou La Launch and Bayou St. John from the Gulf of Mexico. Big Lagoon adjoins Perdido Bay to the east, separating it from Pensacola Bay. Currently, the District owns 810.19 acres along Perdido Bay.

Priority purchases will be concentrated on parcels adjacent to the bay which can enhance water quality protection and mitigate for wetland impacts associated with DOT highway construction in southern Escambia County.

Public Access

All District conservation lands are available for public use. Such uses include fishing, hunting, camping, hiking, boating, swimming, and other recreational and educational activities. Access issues are addressed on a parcel-by-parcel basis prior to acceptance.

Land Acquisition

Approximately 1,447 acres have been identified for possible acquisition. Sufficient lands have been identified to allow for a flexible implementation strategy over at least the next five years. The timing of any given acquisition will depend upon such considerations as: (1) Governing Board policy, (2) Threats to the resource, (3) Availability of willing sellers, (4) Tract size, (5) General market conditions, (6) Available staff resources and (7) Availability of funds.

Southwest Escambia County Ecosystem

Several major estuarine drainages, including Jones Swamp, Bayou Grande, Big Lagoon, and Tarkiln Bay, intersect in southwest Escambia County. These, in turn, comprise portions of the Pensacola and Perdido bay watersheds. The proposed acquisition borders a major urban area and is experiencing encroachment from residential and commercial development. The project area is characterized by an undulating topography where remnants of ancient dune lines alternate with lower intervening swales that drain east or west, parallel to the Gulf coast. The wet prairies in the area are some of the last examples of what may be one of the most diverse plant communities in the southeast, supporting large stands of white-topped pitcher plants and almost 100 other plant species.

Protecting the ecological integrity of this area is very important to the quality of water resources in the Pensacola and Perdido bay systems. Acquisition will preclude new nonpoint pollution sources and will limit stormwater runoff by preventing channelization and placement of new impervious surfaces. Wetlands and upland buffers will be preserved, and riparian buffer zones will be maintained. Additionally, public access and use will be improved and fish, wildlife, and estuarine productivity will be protected.

This acquisition is consistent with a number of major initiatives designed to protect environmental and other public resources in the region. These include water quality treatment systems, acquisition programs for the Jones Swamp Wetland Preserve and the Perdido Pitcher Plant Prairie, and efforts to prevent encroachment on NAS Pensacola. Together with nearby state parks, these acquisitions will provide for a major environmental reserve and greenway system within a rapidly urbanizing area.

Public Access

All District conservation lands are available for public use. Such uses include fishing, hunting, camping, hiking, boating, swimming, and other recreational and educational activities. Access issues are addressed on a parcel-by-parcel basis.

Land Acquisition

Approximately 11,000 acres have been identified for possible acquisition. Sufficient lands have been identified to allow for a flexible implementation strategy over at least the next five years. The timing of any given acquisition will be dependent on such considerations as: (1) Governing Board policy, (2) Threats to the resource, (3) Availability of willing sellers, (4) Tract size, (5) General market conditions, (6) Available staff resources and (7) Availability of funds.

Groundwater Recharge Area

Designated area has groundwater recharge potential.

Escambia River Basin

Beginning at the confluence of the Conecuh River and Escambia Creek above the Florida-Alabama border and discharging into Escambia Bay, the Escambia River corridor contains a rich diversity of plant and animal species, as well as many rare fish and waterfowl. The Escambia River basin is broad and well drained in the upper reaches, and swampy below Molino, Florida. While the overall water quality is considered good, many point and non-point pollution sources empty into the river. Currently the District owns 35,413 acres along the river.

Priority purchases will be concentrated on parcels adjacent to existing District lands around the river mouth and designated tributaries.

Public Access

All District conservation lands are available for public use. Such uses include fishing, hunting, camping, hiking, boating, swimming, and other recreational and educational activities. Access issues are addressed on a parcel-by-parcel basis prior to acceptance.

Land Acquisition

Approximately 6,644 acres have been identified for possible acquisition. Sufficient lands have been identified to allow for a flexible implementation strategy over at least the next five years. The timing of any given acquisition will be dependent on such considerations as: (1) Governing Board policy, (2) Threats to the resource, (3) Availability of willing sellers, (4) Tract size, (5) General market conditions, (6) Available staff resources and (7) Availability of funds.

Garcon Point Ecosystem

This proposed land acquisition project contains most of the Garcon Point Peninsula, which borders Pensacola, Escambia, East and Blackwater bays. The project area is largely undeveloped and includes a variety of natural communities that are in good to excellent condition. The entire tract provides considerable protection to the water quality of the surrounding estuary, as well as harboring a number of rare and endangered species. Priority purchases will be concentrated on parcels adjacent to existing District lands. Currently the District owns 3,245 acres.

The emergent estuarine marsh that borders several miles of shoreline within the project is an important source of organic detritus and nutrients, and serves as a nursery for many of the species found in Pensacola Bay. These wetlands function as both stormwater filtration and a storm buffer area, as well as providing erosion controls to the neighboring uplands. A minimum of 13 endangered or threatened species are known to live in the region including the recently listed federally endangered reticulated flatwoods salamander. The northern wet prairie portion is known to be an outstanding pitcher plant habitat.

Public Access

All District conservation lands are available for public use. Such uses include fishing, hunting, camping, hiking, boating, swimming, and other recreational and educational activities. Access issues are addressed on a parcel-by-parcel basis prior to acceptance.

Land Acquisition

Approximately 3,200 acres have been identified for possible acquisition. Sufficient lands have been identified to allow for a flexible implementation strategy over at least the next five years. The timing of any given acquisition will be dependent on such considerations as: (1) Governing Board policy, (2) Threats to the resource, (3) Availability of willing sellers, (4) Tract size, (5) General market conditions, (6) Available staff resources and (7) Availability of funds.

Blackwater River Basin

Originating in the Conecuh National Forest in Alabama, the Blackwater River has a large portion of its Florida watershed further protected by the Blackwater River State Forest. In all, nearly 50 miles of the river corridor is remote and undeveloped. As a result, the Blackwater is considered one of Florida's best preserved waterways. Acquisition by the Florida Division of Forestry will bring into public ownership much of the lower, least protected portion of river floodplain and estuary. The District will assist in these acquisitions as needed. Currently the District owns 382 acres along the river.

The acquisition area includes a large area of mature longleaf pine forest, considerable bottomland forest and marsh acreage, upland mixed forest, blackwater stream and seepage slope communities. Priority purchases will be concentrated on parcels adjacent to existing District lands. Some 380 acres have been acquired along the Blackwater immediately south of Milton.

Public Access

All District conservation lands are available for public use. Such uses include fishing, hunting, camping, hiking, boating, swimming, and other recreational and educational activities. Access issues are addressed on a parcel-by-parcel basis prior to acceptance.

Land Acquisition

Approximately 11,449 acres have been identified for possible acquisition. Sufficient lands have been identified to allow for a flexible implementation strategy over at least the next five years. The timing of any given acquisition will be dependent on such considerations as: (1) Governing Board policy, (2) Threats to the resource, (3) Availability of willing sellers, (4) Tract size, (5) General market conditions, (6) Available staff resources and (7) Availability of funds.

Yellow/Shoal River Basin

The Yellow River has its headwaters in Conecuh National Forest in Alabama and forms the northern border of Eglin Air Force Base (AFB) across much of eastern Santa Rosa and western Okaloosa counties. The proposed acquisitions would bring much of the remainder of the Yellow River floodplain in Florida under public ownership. Included in the project is a segment of the lower Shoal River, the largest tributary to the Yellow. Large private landowners own a majority of the floodplain in this project, but considerable areas of the bordering and buffer lands must also be acquired to ensure effective management and the protection of water resources. To accomplish these objectives, acquisition of the bordering land within the 100-year floodplain, along with an additional buffer of at least 50-feet, will be required. Highest priority will be given to tracts in the western portion of the project. Priority purchases will be concentrated on parcels adjacent to existing District lands. Currently the District owns 17,742 acres along the river.

Although the Yellow and Shoal rivers exhibit good overall water quality, both are fed largely by rainwater runoff and thus are highly susceptible to pollution from land use activities. The proposed purchase area would provide water quality protection from the Alabama border and encompass roughly 39,000 acres. Purchase of lands northwest of Eglin AFB, along the I-10 corridor, would provide approximately 52,000 acres of land that has excellent potential for future water resource development to supplement the strained potable water sources in southern Santa Rosa and Okaloosa counties. Acquisitions in this area are recommended by the District Regional Water Supply Plan for Okaloosa, Santa Rosa and Walton counties to protect future supply sources.

Public Access

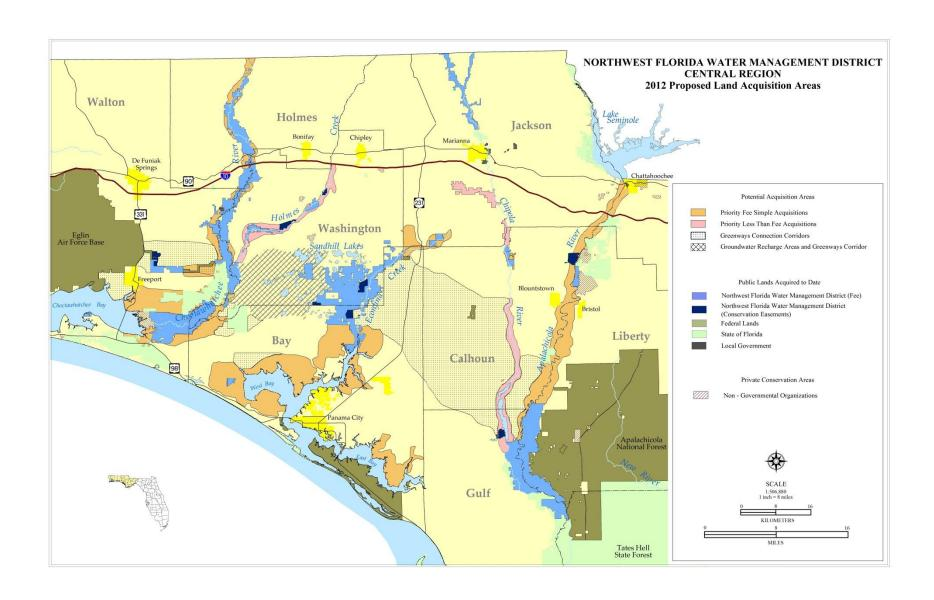
All District conservation lands are available for public use. Such uses include fishing, hunting, camping, hiking, boating, swimming, and other recreational and educational activities. Access issues are addressed on a parcel-by-parcel basis prior to acceptance.

Land Acquisition

Approximately 40,682 acres have been identified for possible acquisition. Sufficient lands have been identified to allow for a flexible implementation strategy over at least the next five years. The timing of any given acquisition will be dependent on such considerations as: (1) Governing Board policy, (2) Threats to the resource, (3) Availability of willing sellers, (4) Tract size, (5) General market conditions, (6) Available staff resources and (7) Availability of funds.

Groundwater Recharge Areas

In Escambia and Santa Rosa counties, the Sand-and-Gravel Aquifer is the principal source of potable water for public supply. The Sand-and-Gravel Aquifer is unconfined or poorly confined, making it particularly susceptible to contamination by land uses. Land acquisition along the I-10 corridor between the Yellow and Blackwater rivers in Santa Rosa County would protect recharge areas that are particularly important for future water supply sources.



Lafayette Creek

Originating in south central Walton County, the Lafayette Creek drainage basin is located due east and north of Freeport, Florida. The main stem of the creek begins about seven miles east of Freeport and runs due west for about six miles before it turns south and empties into LaGrange Bayou/Choctawhatchee Bay. Additional purchases along the creek will protect many diverse natural communities and habitat types. In addition, any proposed acquisitions will also protect a portion of the water resources of Magnolia and Wolf creeks, both of which are significant tributaries to Lafayette Creek. Currently, the District owns 3,160 acres along the creek, including 420 acres for DOT mitigation purposes.

The area between the Choctawhatchee River and Eglin Air Force Base is part of the Northwest Florida Greenway Corridor which serves to protect open space stretching from the Apalachicola National Forest to Eglin Air Force Base. It is intended to preserve environmentally sensitive areas, sustain existing military lands and airspace, maintain the economic viability of forest lands and provide recreation. The District, in cooperation with Eglin Air Force Base, acquired a 1,095.3-acre conservation easement from Nokuse Plantation utilizing Department of Defense Readiness and Environment Initiative (REPI) funds. Acquisition of this Conservation Easement will ensure the protection of seepage streams within the Magnolia and Lafayette Creeks and buffer Eglin Air Force Base lands to the west.

Public Access

All District conservation lands are available for public use. Such uses include fishing, hunting, camping, hiking, boating, swimming, and other recreational and educational activities. Access issues are addressed on a parcel-by-parcel basis prior to acceptance.

Land Acquisition

Approximately 5,800 acres have been identified for possible acquisition. Sufficient lands have been identified to allow for a flexible implementation strategy over at least the next five years. The timing of any given acquisition will be dependent on such considerations as: (1) Governing Board policy, (2) Threats to the resource, (3) Availability of willing sellers, (4) Tract size, (5) General market conditions, (6) Available staff resources and (7) Availability of funds.

Choctawhatchee River/Holmes Creek Basin

Originating in Alabama and flowing into Choctawhatchee Bay, the Choctawhatchee River/Holmes Creek basin drains roughly 3,300 square miles of northwest Florida, encompassing the second largest floodplain in the state. Although the river basin exhibits more localized water quality problems than most in northwest Florida, the overall water quality is considered good. The river basin encompasses several springs and a variety of habitats including bottomland hardwood forests, marshes and Tupelo-Cypress swamps.

Due to the river corridor's undeveloped nature, the basin provides habitat for a variety of native wildlife, including several endangered plant and animal species. The river also serves as a breeding and migratory area for both the Alligator Gar and the Gulf Sturgeon. The District currently owns 63,388 acres along the river and/or creek in fee and less-than-fee. Priority purchases will be concentrated on parcels adjacent to existing District lands, around the river's mouth and designated tributaries such as Holmes Creek and such other projects that can mitigate for wetland impacts associated with DOT highway construction.

Public Access

All District conservation lands are available for public use. Such uses include fishing, hunting, camping, hiking, boating, swimming, and other recreational and educational activities. Access issues are addressed on a parcel-by-parcel basis prior to acceptance.

Land Acquisition

Approximately 55,064 acres have been identified for fee simple acquisition on the Choctawhatchee River and Holmes Creek, and 7,000 acres have been identified for possible less-than-fee acquisition on Holmes Creek. Sufficient lands have been identified to allow for a flexible implementation strategy over at least the next five years. The timing of any given acquisition will be dependent on such considerations as: (1) Governing Board policy, (2) Threats to the resource, (3) Availability of willing sellers, (4) Tract size, (5) General market conditions, (6) Available staff resources and (7) Availability of funds.

West Bay Buffer

West Bay is the westernmost embayment of the St. Andrew Bay estuary. The bay supports notable shellfish and seagrass communities, important fisheries, and other environmental and economic resources. The West Bay watershed is characterized by extensive pine flatwoods, as well as hardwood forests, cypress wetlands, mixed-forested wetlands, freshwater marshes, wet prairie and other wetlands. Salt marshes, inland forested wetlands, and associated upland communities are especially prominent in several areas, including the Breakfast Point peninsula and adjacent to the Burnt Mill and Crooked Creek tributaries.

Like other estuaries, the bay is vulnerable to impacts associated with intensive residential and commercial development. Such potential impacts include the long-term effects of nonpoint source pollution and habitat loss and fragmentation. The proposed acquisition would help prevent such degradation by preserving intact an extensive ecosystem of forests, scrub, salt marshes, and freshwater wetlands. The acquisition would preclude new sources of pollution, prevent habitat loss and fragmentation, and protect the stability and integrity of littoral vegetation. Preserving intact the associated wetland and upland communities in the vicinity of the bay would also protect water quality by providing a substantial riparian buffer and maintaining the natural hydrology in the vicinity of the bay. The District currently owns 719 acres in the West Bay Buffer.

In addition to providing for water resource protection and public use, this acquisition will be consistent with several ongoing initiatives, including the West Bay Sector Plan. These initiatives also include efforts to restore seagrass communities in the bay and to improve the treatment and management of domestic wastewater.

Public Access

All District conservation lands are available for public use. Such uses include fishing, hunting, camping, hiking, boating, swimming, and other recreational and educational activities. Access issues are addressed on a parcel-by-parcel basis prior to acceptance.

Land Acquisition

Approximately 47,281 acres have been identified for possible acquisition. Sufficient lands have been identified to allow for a flexible implementation strategy over at least the next five years. The timing of any given acquisition will be dependent on such considerations as: (1) Governing Board policy, (2) Threats to the resource, (3) Availability of willing sellers, (4) Tract size, (5) General market conditions, (6) Available staff resources and (7) Availability of funds.

Econfina Creek

Econfina Creek is the major contributor to Deer Point Lake, which serves as the public water supply for Bay County, including Panama City, Panama City Beach and neighboring communities. The proposed purchases along the creek contain several spring-run streams, which are imperiled biological communities. The slope forest communities that border considerable lengths of the creek contain some of the highest species diversities encountered in Florida. The sand hills portion of the project features high rolling pinelands, steephead ravines and numerous sandhill upland lakes. Much of the sand hills area is of excellent quality, with nearly intact ground cover of wiregrass and dropseed. At least 18 species of rare or endangered plants inhabit the sand hills area. Because of the upland nature of the sand hills sites, the region is being developed with little regulatory restriction. The District currently owns over 43,762 acres in fee and less-than-fee, including the 2,155-acre Sand Hill Lakes Mitigation Bank. Priority purchases will be concentrated on parcels adjacent to existing District lands and parcels with significant recharge.

Public Access

All District conservation lands are available for public use. Such uses include fishing, hunting, camping, hiking, boating, swimming, and other recreational and educational activities. Access issues are addressed on a parcel-by-parcel basis prior to acceptance.

Land Acquisition

Approximately 39,679 acres have been identified for possible acquisition. Sufficient lands have been identified to allow for a flexible implementation strategy over at least the next five years. The timing of any given acquisition will be dependent on such considerations as: (1) Governing Board policy, (2) Threats to the resource, (3) Availability of willing sellers, (4) Tract size, (5) General market conditions, (6) Available staff resources and (7) Availability of funds.

Groundwater Recharge Areas

The upper portion of the acquisition project is a significant recharge area of the Floridan Aquifer. The majority of the acreage purchased by the District and targeted for future purchase is one of the most important recharge areas for the Floridan Aquifer in northwest Florida. Recharge rates in the area have been estimated at 25 to 40 inches per year, and this recharge drives the spring flows along Econfina Creek, the largest tributary of the Deer Point Lake Reservoir. The reservoir currently provides approximately 50 million gallons per day for public supply and industrial water uses in Bay County.

Sandy Creek Basin

Sandy Creek is a major tributary of East Bay, the easternmost embayment of the St. Andrew Bay estuary. The creek's basin is characterized by extensive pine flatwoods, as well as hardwood forests, saltmarshes, cypress wetlands, mixed forested wetlands, freshwater marshes, wet prairie and other wetlands. Salt and freshwater marshes, inland forested wetlands, and associated upland communities are especially prominent along the creek and its tributaries.

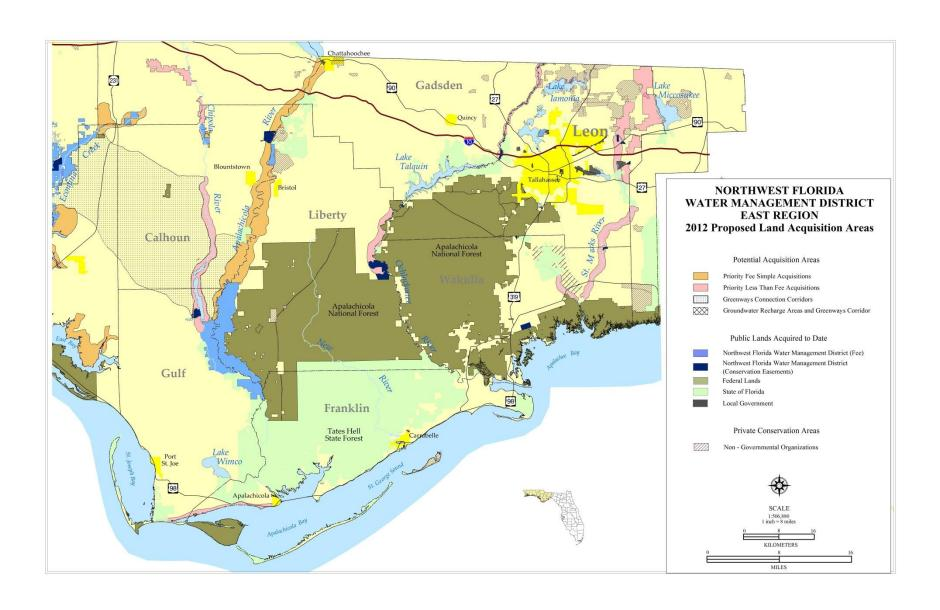
Preservation of the Sandy Creek basin will protect a major tributary basin of East Bay. In so doing, it would preserve water quality and a mosaic of interconnected upland, wetland, stream, and estuarine habitats. The acquisition would also protect water quality by providing a substantial riparian buffer and maintaining natural hydrology.

Public Access

All District conservation lands are available for public use. Such uses include fishing, hunting, camping, hiking, boating, swimming, and other recreational and educational activities. Access issues are addressed on a parcel-by-parcel basis prior to acceptance.

Land Acquisition

Approximately 15,000 acres have been identified for acquisition. Sufficient lands have been identified to allow for a flexible implementation strategy over at least the next five years. The timing of any given acquisition will be dependent on such considerations as: (1) Governing Board policy, (2) Threats to the resource, (3) Availability of willing sellers, (4) Tract size, (5) General market conditions, (6) Available staff resources and (7) Availability of funds.



Chipola River Basin

A new area along the Middle Chipola River has been identified for less-than-fee acquisition. The area is comprised of approximately 2,400 acres in northern Calhoun and southern Jackson counties. Acquisition of this tract will protect over 3.4 miles of the west bank and 4.25 miles of the east bank of the Chipola, River. In 2009, the District acquired 1,377.76 acres in fee along the Middle Chipola River, including the "Look-N-Tremble" rapids. The District now owns a total of 9,094 acres in fee simple and holds a conservation easement on 810 acres in the Chipola River Basin.

Two additional areas have been identified for less-than-fee acquisition along the Chipola River. The first is comprised of approximately 6,000 acres in the Spring Lake/Spring Group area located in central Jackson County. Acquisition of the Spring Lake/Spring Group area and its numerous springs, which ultimately flow into Dry Creek, a significant tributary stream to the Chipola, will provide enhanced water resource protection to the area.

The second proposed less-than-fee acquisition contains a core tract of roughly 20,000 acres in the river basin in Calhoun and Gulf counties. The Chipola River is the largest tributary to the Apalachicola River and its mostly spring-fed waters make an important and consistent contribution of sediment-free water to the Apalachicola. The degree of biological diversity of the Chipola appears to be nearly as high as that of the Apalachicola. Priority purchases will be focused along the middle reaches of the Chipola River.

Public Access

All District conservation lands are available for public use. Such uses include fishing, hunting, camping, hiking, boating, swimming, and other recreational and educational activities. Access issues are addressed on a parcel-by-parcel basis prior to acceptance.

Land Acquisition

Approximately 1,025 acres has been identified for possible fee acquisition and 28,400 acres have been identified for possible less-than-fee acquisition. Sufficient lands have been identified to allow for a flexible implementation strategy over at least the next five years. The timing of any given acquisition will be dependent on such considerations as: (1) Governing Board policy, (2) Threats to the resource, (3) Availability of willing sellers, (4) Tract size, (5) General market conditions, (6) Available staff resources and (7) Availability of funds.

Apalachicola Bay/St. Vincent Sound Buffer

Apalachicola Bay has been recognized as a resource of state, federal, and international significance. The bay has extensive fish and shellfish resources, and it supports noteworthy commercial and recreational fisheries and other recreational and economic activities. It has been designated an Outstanding Florida Water, a State Aquatic Preserve, and an International Biosphere Reserve. It includes the Apalachicola Bay National Estuarine Research Reserve and the St. Vincent National Wildlife Refuge. State and federal agencies, as well as the NWFWMD, have made extensive investments in acquiring and protecting lands throughout the basin. This project would provide an important addition to these efforts.

Like other northwest Florida estuaries, Apalachicola Bay is vulnerable to impacts associated with development. Such potential impacts include the long-term effects of non-point source pollution and habitat loss and fragmentation. The proposed acquisition would help prevent such degradation by preserving intact the integrated forest and wetland community bordering St. Vincent Sound and Apalachicola Bay. The acquisition would preclude new sources of pollution, prevent habitat loss and fragmentation, and protect the stability and integrity of littoral vegetation. The acquisition would also protect water quality by providing a substantial riparian buffer and precluding new impervious surfaces and channelization.

The land targeted through this project is immediately adjacent to some of the most productive oyster harvesting areas of the Apalachicola Bay system, including the Indian Lagoon, Scorpion and Paradise bars.

Public Access

All District conservation lands are available for public use. Such uses include fishing, hunting, camping, hiking, boating, swimming, and other recreational and educational activities. Access issues are addressed on a parcel-by-parcel basis prior to acceptance.

Land Acquisition

Approximately 5,200 acres have been identified for less-than-fee acquisition. Sufficient lands have been identified to allow for a flexible implementation strategy over at least the next five years. The timing of any given acquisition will be dependent on such considerations as: (1) Governing Board policy, (2) Threats to the resource, (3) Availability of willing sellers, (4) Tract size, (5) General market conditions, (6) Available staff resources and (7) Availability of funds.

Upper Apalachicola River Basin

The Apalachicola River begins below Lake Seminole at the confluence of Chattahoochee and Flint rivers. It has the largest floodplain in the state and is widely regarded as one of the state's most important natural resources. The Apalachicola River supports the highly productive fishery in Apalachicola Bay, and more endangered plant species can be found along the river's upper stretches than in any comparably-sized river in the state. The District owns 36,823 acres of river floodplain and holds a conservation easement on 1,544 acres.

Major habitat types along the Apalachicola River include coastal marshes, freshwater marshes, flatwoods and bottomland hardwood swamp. Water tupelo, Ogeechee tupelo, Bald cypress, Carolina ash and Swamp tupelo have been identified in the floodplain, as well as numerous species of rare fish. Substantial additional acreage of the Apalachicola system is owned by other public agencies and private conservation organizations. Priority purchases will be concentrated on parcels adjacent to existing District lands, other conservation lands and designated tributaries.

Public Access

All District conservation lands are available for public use. Such uses include fishing, hunting, camping, hiking, boating, swimming, and other recreational and educational activities. Access issues are addressed on a parcel-by-parcel basis prior to acceptance.

Land Acquisition

Approximately 50,132 acres have been identified for possible fee acquisition. Sufficient lands have been identified to allow for a flexible implementation strategy over at least the next five years. The timing of any given acquisition will be dependent on such considerations as: (1) Governing Board policy, (2) Threats to the resource, (3) Availability of willing sellers, (4) Tract size, (5) General market conditions, (6) Available staff resources and (7) Availability of funds.

Ochlockonee River Basin

The Ochlockonee River originates in the coastal plain of Georgia and traverses parts of five Florida counties. Water quality in the river is lowest when it enters Florida and generally improves as it moves to the Gulf of Mexico. The Ochlockonee is primarily fed by rainwater runoff, hence highly susceptible to pollution of land use activities. Large parts of the watershed are publicly owned, including Joe Budd Wildlife Management Area, Lake Talquin State Forest and Apalachicola National Forest. The District's primary focus is to acquire less-than-fee rights on privately owned floodplain land separating existing federal/state properties. Public ownership of the erosion-prone lands bordering this usually fast flowing river will reduce the likelihood of water quality degradation. The District presently has 3,675 acres in less-than-fee (conservation easement) in the area.

Public Access

All District conservation lands are available for public use. Such uses include fishing, hunting, camping, hiking, boating, swimming, and other recreational and educational activities. Access issues are addressed on a parcel-by-parcel basis prior to acceptance.

Land Acquisition

Approximately 11,767 acres have been identified for less-than-fee acquisition. Sufficient lands have been identified to allow for a flexible implementation strategy over at least the next five years. The timing of any given acquisition will be dependent on such considerations as: (1) Governing Board policy, (2) Threats to the resource, (3) Availability of willing sellers, (4) Tract size, (5) General market conditions, (6) Available staff resources and (7) Availability of funds.

St. Marks/Wakulla Rivers

The Wakulla River originates at Wakulla Springs and flows south approximately 10 miles to join the St. Marks River at the town of St. Marks. The St. Marks River starts east of Tallahassee as a tiny stream, widens considerably below Horn Spring, and then disappears underground at Natural Bridge. Reemerging as a much stronger river at St. Marks Spring, it flows 11 miles to its confluence with the Wakulla River. While the lower reach of the river below the town of St. Marks is protected and preserved as part of the St. Marks National Wildlife Refuge, much of the remainder of the two river watersheds is threatened by active riverfront development and in the adjacent highlands. The St. Marks supports one of the most heavily used inshore saltwater fisheries in north Florida, the viability of which is largely dependent on the quality of freshwater flowing into the estuarine system. Both the Wakulla Springs State Park and the St. Marks National Wildlife Refuge are major refuges for numerous biological species. Much of the remaining privately owned land is timberland that is under intense development pressure. The District presently has 1,376 acres under less-than-fee acquisition in the area.

BluePrint 2000

In December 2003, the Northwest Florida Water Management District and the City of Tallahassee-Leon County BluePrint 2000 Intergovernmental Agency entered into a five-year Memorandum of Agreement (MOA) to work cooperatively to acquire conservation easements to protect and preserve the water resources of the St. Marks River basin in Leon County. Although this MOA has now expired, the District and BluePrint 2000 successfully purchased conservation easements on a 132.62-acre tract and 194.5-acre tract, both located in Leon County.

Land Acquisition

Approximately 45,456 acres have been identified for possible acquisition. Sufficient lands have been identified to allow for a flexible implementation strategy over at least the next five years. The timing of any given acquisition will be dependent on such considerations as: (1) Governing Board policy, (2) Threats to the resource, (3) Availability of willing sellers, (4) Tract size, (5) General market conditions, (6) Available staff resources and (7) Availability of funds.

Implementation of the 2010-2011 Work Plan

During the 2010-2011 fiscal year, the District completed 1,380.16 acres of fee simple land acquisitions and 1,095.3 acres of less-than-fee acquisitions. A summary of the acquisition projects are listed below.

A purchase in 2011 will provide an additional three miles of protection along the east side of the Apalachicola River. The District purchased 1,316.7 acres on Apalachicola River in Liberty County. The parcel is adjacent to The Nature Conservancy's Apalachicola Bluffs and Ravines. This property was acquired with Florida Forever Funds and General Fund.

An addition containing 61.46 acres in the upper Econfina Creek basin was purchased by the District in July 2011. The tract is a slash pine plantation planted on xeric sandhill upland habitat. The southern one-quarter of the property consists of a seepage stream system associated with the upper basin of Econfina Creek while an old borrow pit occupies the northeast corner of the tract. The parcel is located west of County Road 167 and is adjacent to existing District land to the west. The purchase was made with District Land Acquisition funds.

The Governing Board approved the purchase of a conservation easement on 1,095.3 acres in Walton County in the Choctawhatchee River/Holmes Creek basin in August 2010. The District received the development and land use conversion rights through this easement. The majority of the property consists of former agricultural land interspersed with seepage streams associated with the watersheds of Magnolia and Lafayette Creeks. Purchase of this conservation easement enhanced the water resource protection/preservation efforts of Magnolia and Lafayette Creeks and enhanced base buffering for Eglin Air Force Base. The District utilized Department of Defense Readiness and Environment Initiative (REPI) funds to acquire this conservation easement.

Land Management

The District also completed numerous land management activities during fiscal year 2010-2011. Management and restoration efforts, including prescribed burns, native species planting and timber harvesting, continue across the District's 212,372 managed acres. In addition, the District maintains and improves public access and recreational amenities, such as boat ramps, primitive campsites, and day use (swimming and picnic) areas. In the pages that follow, **Table 1** and **Table 2** provide additional information on specific land restoration activities completed during the year. The projected 2011-2012 staffing and management budget by water management area can be found in **Table 3**.

To date, the District has conserved and protected 224,775 acres primarily through fee simple acquisition. These lands protect natural systems, wetland and floodplain functions, groundwater recharge, surface and groundwater quality, and fish and wildlife habitat. District-owned lands are all accessible to the public and are managed to protect water resources while allowing public access and resource-based recreation. Management and restoration efforts, including prescribed burns, native species planting, and timber harvesting, continue across 212,372 managed acres. In

addition, the District maintains and improves public access and recreational amenities, such as boat ramps, primitive campsites, and day use (swimming and picnic) areas.

District lands include the majority of the Escambia and Choctawhatchee river floodplains, as well as extensive lands along the Yellow, Shoal, Blackwater, Chipola, Perdido, and Apalachicola rivers; Econfina, Holmes and Lafayette creeks; and on Garcon Point, Live Oak Point, and Perdido Bay. In addition, the District manages and conducts habitat restoration/maintenance on Live Oak Point, Sand Hill Lakes Mitigation Bank (SHLMB) and Ward Creek West. The District has also acquired the majority of the recharge area for springs that discharge into Econfina Creek and form a crucial component of the water contribution to Deer Point Lake Reservoir. Also, the District helped Escambia County preserve Jones Swamp as a conservation and greenway area and has assisted in local government land acquisitions within Leon County.

Land Management Accomplishments (FY 2010-2011)

- Public meetings were held to discuss public recreation on District lands along the Chipola and Apalachicola rivers. The District's management strategy is to protect and restore natural areas while providing public access and compatible recreation. Activities planned include hunting, fishing, boating, canoeing/kayaking, hiking, nature appreciation, primitive camping, and other activities that are compatible with water resource protection and restoration.
- The District, in cooperation with Liberty County, completed road repairs and improvements to the Florida River Island road system within the Apalachicola River Water Management Area. Additionally, the District completed trail development for the Old River Trail in cooperation with the City of Milton.

Restoration

The NWFWMD accomplishes water resource restoration through several interrelated programs, primarily SWIM, Land Management, and Mitigation.

Approved NWFWMD plans with substantial restoration components include the following:

- Apalachicola River and Bay Management Plan (1996)
- Pensacola Bay System SWIM Plan (1997)
- Lake Jackson Management Plan (1997)
- Choctawhatchee River and Bay SWIM Plan (2002)
- St. Andrew Bay Watershed SWIM Plan (2000)
- St. Marks River Watershed SWIM Plan (2009)
- Ochlockonee River and Bay SWIM Plan (draft)
- Perdido River and Bay SWIM Plan (draft)
- Tate's Hell State Forest Hydrologic Restoration Plan (2010)
- Florida Forever Capital Improvements Plan

Restoration Accomplishments (FY 2010-2011)

• In January 2011, the District completed its largest over story and groundcover habitat restoration project in a single year. In our ongoing reforestation and groundcover habitat restoration program, the District completed hand planting of 2,806 acres of disturbed longleaf

pine, mixed bottomland hardwood, wet pine flatwoods, and wiregrass habitat across northwest Florida. These habitat restoration activities enhance groundwater recharge and improve wetland functions and also offset wetland losses due to Department of Transportation projects.

- Over 1.6 million longleaf pine tubelings were planted on the Perdido River, Choctawhatchee River/Holmes Creek, and Econfina Creek water management areas (WMAs). More than 35,000 mixed bottomland hardwood and cypress trees were planted on 87 acres within the Perdido, Yellow, Choctawhatchee, and Econfina WMAs, and for the Womack Creek mitigation project in Tate's Hell State Forest.
- The District also reestablished groundcover habitat, planting over 950,000 plugs of upland/wetland wiregrass, toothache grass, and mixed wet pine flatwood species on disturbed habitat sites on the Perdido, Yellow, Choctawhatchee, and Econfina WMAs and in the Sand Hill Lakes Mitigation Bank and the Ward Creek West mitigation tract.
- Seeds for most District groundcover projects were collected from District land on Garcon Point and the Econfina Creek WMA. The District continues to research, refine and establish new habitat restoration techniques that increase species diversity and ecosystem health.
- Construction of two oyster shell reefs was completed at Live Oak Point on Choctawhatchee Bay. The reefs are approximately 130 feet and 180 feet in length respectively, and they will help to abate erosion and restore marsh and shellfish habitat. Five hundred plants, including *Spartina patens*, *Spartina alterniflora*, and *Juncus roemerianus*, were planted between the reefs and mean high water.
- The District completed the Pine Log Creek basin restoration project of the Tate's Hell restoration plan, enhancing wetlands, restoring historic drainage, and improving water quality across a 15,300-acre basin. Three miles of dirt logging roads and adjacent ditches were removed; and 11 hardened low water crossings, 30 ditch plugs, and other structures were installed.
- SWIM plans have been drafted for the Ochlockonee River and Bay and Perdido River and Bay watersheds. Encompassed strategies are expected to include stormwater treatment and habitat restoration.
- Grant recipients have continued progress in completing Florida Forever capital improvement projects with watershed benefits. Three projects were completed in 2011 within Walton, Washington, and Franklin, counties. Together, these activities provided restoration and new water quality treatment for approximately 213 acres.
- With grant funding assistance from the District, University of Florida Institute of Food and Agricultural Sciences (IFAS) researchers continued work in Jackson County toward development of farming techniques that protect water resources while enhancing economic productivity. Through this effort, sod based conservation farming systems have demonstrated reduced water usage and nitrogen applications while achieving improved production yields and reduced costs.
- The Econfina Creek Springs Complex restoration project was completed in 2011. At Pitt Spring, the spring bank was restored to natural habitat and function. The concrete retaining wall was removed and replaced with gently sloping natural vegetation and limestone rocks to

create a more natural setting. Debris, eroded sediment, and a rock that had blocked spring flow were removed. Other activities completed at Pitt and Sylvan springs include trails, overlooks, other access/recreation facilities, sediment removal, and erosion abatement.

 With funding assistance from the District and other partners, Blueprint 2000 and the City of Tallahassee have made substantial progress toward completion of the Cascades Park Watershed Restoration Project. Components under construction include major stormwater ponds, retaining walls, utility relocations, landscaping to support littoral vegetation, and stream reconstruction, all within the St. Marks River watershed.

Table 1: Restoration, Enhancement and Maintenance (2011)

		Acr	es Burne	d			Acre	es Planted	ì			Acres H	arveste	i	Acres Treated
Water Management Area	Total	Fuel Reduction	Site Preparation	Growing Season	Wiregrass Propagation	Total	Wiregrass	Longleaf Pine	Slash Pine	Replanted	Total	Restoration	Thinning	Habitat Restoration	For Invasive, Non- native or Off-site Species
Escambia River	132	132													
Garcon Point	202	202													89
Blackwater River															1
Yellow River	444	429		15											3
Perdido River	477	178	299								199			199	10
Choctawhatchee River	2,316	2,316				87	16	71			214	37	177		46
Econfina Creek	5,926	4,064	101	539	1,222	1,307		1,307			308	101	207		6
St. Andrews	125	103		22											
Carter Restoration	719	425		294		15	15								
Ward Creek West	189	189				17	17								
Devils Swamp Restoration	1,427	1,427													
Chipola River	369	292		77											
Apalachicola River															
Lake Jackson															
Totals	12,326	9,757	400	947	1,222	1,426	48	1,378			721	138	384	199	155

Table 2: Access and Recreation Management (2011)

	Primitive Campsites	Picnic Grounds	Public Parks	Parking Areas	Reserved Group Sites	Boat Landings	Portolet Stations	Horse Trail	Canoe Trail	Hiking Trail	Nature Trail	Bike Trail	Access Road	Group Use Permits	Birding	Nature Trail	General Purpose	Information Signs	Weather Pavilions
Water Management Area	Pri		Imbe				Po	Ho			Z aintai		Ac	Issued		Z Maps/Bro Print	chure		≧ Installed
Escambia River	13	9	8	9	1	8	11			1	2		27	26				20	2
Garcon Point				3						3			3			3,450		10	
Blackwater River		1				1					1							2	1
Yellow River	9	2	7	6		4	4		50				47					10	
Perdido River		3	3	4	1	3	4	3	9				32	12				80	1
Choctawhatchee River	8	9	12	12		10	8		15				43					80	4
Econfina Creek	10	14	8	18	5	4	14	56	22	18	2		24	201				279	8
Chipola River	3	1	3	3		3	2	5	14	4	1	2	6						1
Apalachicola River	2	1	1	3		3	1				4		5						2
Lake Jackson			1	2				9		5	1	9	4						1
Totals	45	40	43	60	7	36	44	73	110	31	11	11	191	239	_	3,450		481	20

Table 3: Projected Funding, Staffing and Resource Management for FY 2011-2012

Region	Water Management Area	Acres	Assigned Staff	Total Funding	Funding for Resource Management
	Escambia	35,413		\$488,278	\$422,300
	Escambia Conservation Easements	19		\$1,396	\$500
	Garcon Point	3,245		\$205,506	\$149,400
Western	Yellow/Escribano	17,742		\$294,316	\$246,889
western	Blackwater	382		\$81,382	\$58,750
	Perdido	6,261		\$408,131	\$339,100
	Perdido Conservation Easements	4		\$1,152	\$500
	Western Region Total	63,066	3	\$1,480,161	\$1,217,439
	Choctawhatchee	60,848		\$1,055,290	\$894,100
	Choctawhatchee/Holmes Conservation Easements	2,537		\$3,741	\$500
	Econfina	39,174		\$1,479,316	\$1,248,150
Central	St. Andrew/Econfina Conservation Easements	2,433		\$4,762	\$500
	Ward Creek West	719		\$20,686	\$13,500
	Carter Restoration	2,155		\$203,100	\$191,250
	Central Region Total	107,866	5	\$2,766,895	\$2,348,000
	Chipola	9,094		\$375,484	\$270,500
	Apalachicola	36,823		\$454,076	\$361,050
	Apalachicola/Chipola Conservation Easements	2,360		\$4,581	\$500
Eastern	Lake Jackson	516		\$52,173	\$2,295
	St. Marks Conservation Easements	1,376		\$4,783	\$750
	Ochlockonee Conservation Easements	3,675		\$5,848	\$750
	Eastern Region Total	53,844	2	\$896,945	\$635,845
	Regional Totals	224,776	10	\$5,144,001	\$4,201,284
Management A	Administration		4	\$896,053	\$433,600
	Grand Total	224,776	14	\$6,040,054	\$4,634,884

APPENDIX

DEP Florida Forever Priority List

Rank	Substantially Complete Projects	County ¹	Remaining	Cumulative	
			Acres	Acres ²	Priority ³
	Estero Bay			2,359	High
	Charlotte Harbor Estuary			9,233	High/Med
-	Spruce Creek		449	9,682	Medium
	South Walton County Ecosystem		3,243	12,925	Med/Low
	Save Our Everglades		371	13,296	Low
б	Lochloosa Wildlife		4,828	18,124	Low
	Subtotal: 6 Projects	1% of acreage on list			
	Critical Historical Resources Projects	· ·		Cum. Acres ²	
	Windover Archaeological Site	Brevard	8	8	High
2	Pierce Mound Complex	1.5	561		High
	Three Chimneys	Volusia	56		High/Med
	Okeechobee Battlefield	Okeechobee	89		Medium
	Battle of Wahoo Swamp		853	1,568	Med/Low
6	Pineland Site Complex	Lee	148	1,716	Low
	Subtotal: 6 Projects	0.1% of acreage on list			
Rank	Climate Change Lands Projects	County ¹	Rem. Acres	Cum. Acres ²	WP Priority ³
1	Florida Keys Ecosystem		8,571	8,571	High
2	Caber Coastal Connector	Levy	7,804	16,375	High
	North Key Largo Hammocks	Monroe	864	17,239	High
4	Northeast Florida Blueway	Duval/ St.Johns/ Flagler	13,118	30,356	High
E	St. Joe Timberland	Bay/ Franklin/ Gadsden/ Gulf/ Jefferson/ Leon/ Liberty/ Taylor/	89.976	120,333	High/Med
3	St. Jue Tilliberaliu	Wakulla/ Walton/ Washington	09,970	120,333	nigii/ivieu
	Coupon Bight / Key Deer	Monroe	1,641	121,973	Low
7	St. Johns River Blueway BA	St. Johns	26,212	148,186	Low
	Florida Springs Coastal Greenway	Citrus	9,930	158,116	Low
	Terra Ceia		2,474	160,590	Low
10	Archie Carr Sea Turtle Refuge	Brevard/ Indian River	245	160,835	Low
11	Dickerson Bay / Bald Point	Wakulla/ Franklin	2,972	163,806	Low
12	West Bay Preservation Area NP	Bay	4,494	168,300	Low
	Garcon Ecosystem	Santa Rosa	3,835	172,135	Low
14	Peaceful Horse Ranch	Desoto	4.177	176.312	Low
	Peaceful Horse Ranch Tiger / Little Tiger Island			176,312 177.453	Low
	Tiger / Little Tiger Island	Nassau	1,141	176,312 177,453	Low
15	Tiger / Little Tiger Island Subtotal: 15 Projects	Nassau 9% of acreage on list	1,141 177,453	177,453	Low
15	Tiger / Little Tiger Island	Nassau 9% of acreage on list County ¹	1,141 177,453 Rem. Acres	177,453 Cum. Acres ²	
15 Rank	Tiger / Little Tiger Island Subtotal: 15 Projects	Nassau 9% of acreage on list County Washington/ Bay/ Jackson/ Wakulla/ Leon/ Hamilton/	1,141 177,453 Rem. Acres	177,453	Low
15 Rank 1	Tiger / Little Tiger Island Subtotal: 15 Projects Partnerships & Regional Incentives Projects Florida's First Magnitude Springs	Nassau 9% of acreage on list County Washington/ Bay/ Jackson/ Wakulla/ Leon/ Hamilton/ Madison/ Lafayette/ Levy/ Marion/ Hernando	1,141 177,453 Rem. Acres	177,453 Cum. Acres ² 5,771	Low WP Priority ³ High
15 Rank 1	Tiger / Little Tiger Island Subtotal: 15 Projects Partnerships & Regional Incentives Projects Florida's First Magnitude Springs Northeast Fla Timberlands & Watershed Reserve	Nassau 9% of acreage on list County Washington/ Bay/ Jackson/ Wakulla/ Leon/ Hamilton/ Madison/ Lafavette/ Levy/ Marion/ Hernando Duval/ Nassua/ Clay	1,141 177,453 Rem. Acres 5,771 87,481	177,453 Cum. Acres ² 5,771 93,252	Low WP Priority ³ High
15 Rank 1 2 3	Tiger / Little Tiger Island Subtotal: 15 Projects Partnerships & Regional Incentives Projects Florida's First Magnitude Springs Northeast Fla Timberlands & Watershed Reserve Brevard Coastal Scrub Ecosystem	Nassau 9% of acreage on list County Washington/ Bay/ Jackson/ Wakulla/ Leon/ Hamilton/ Madison/ Lafavette/ Levy/ Marion/ Hernando Duval/ Nassua/ Clay Brevard	1,141 177,453 Rem. Acres 5,771 87,481 23,160	177,453 Cum. Acres² 5,771 93,252 116,413	Low WP Priority ³ High High High
15 Rank 1 2 3 4	Tiger / Little Tiger Island Subtotal: 15 Projects Partnerships & Regional Incentives Projects Florida's First Magnitude Springs Northeast Fla Timberlands & Watershed Reserve Brevard Coastal Scrub Ecosystem Indian River Lagoon Blueway	Nassau 9% of acreage on list County Washington/ Bay/ Jackson/ Wakulla/ Leon/ Hamilton/ Madison/ Lafavette/ Levy/ Marion/ Hernando Duval/ Nassua/ Clay Brevard Volusia/ Brevard/ Indian River/ St. Lucie/ Martin	1,141 177,453 Rem. Acres 5,771 87,481 23,160 19,847	177,453 Cum. Acres ² 5,771 93,252 116,413 136,259	Low WP Priority ³ High High High High
15 Rank 1 2 3 4 5	Tiger / Little Tiger Island Subtotal: 15 Projects Partnerships & Regional Incentives Projects Florida's First Magnitude Springs Northeast Fla Timberlands & Watershed Reserve Brevard Coastal Scrub Ecosystem Indian River Lagoon Blueway Escribano Point	Nassau 9% of acreage on list County Washington/ Bay/ Jackson/ Wakulla/ Leon/ Hamilton/ Madison/ Lafavette/ Levy/ Marion/ Hernando Duval/ Nassua/ Clay Brevard Volusia/ Brevard/ Indian River/ St. Lucie/ Martin Santa Rosa	1,141 177,453 Rem. Acres 5,771 87,481 23,160	177,453 Cum. Acres ² 5,771 93,252 116,413 136,259 138,058	Low WP Priority ³ High High High High High High
15 Rank 1 2 3 4 5 6	Tiger / Little Tiger Island Subtotal: 15 Projects Partnerships & Regional Incentives Projects Florida's First Magnitude Springs Northeast Fla Timberlands & Watershed Reserve Brevard Coastal Scrub Ecosystem Indian River Lagoon Blueway Escribano Point Corkscrew Regional Ecosystem Watershed	Nassau 9% of acreage on list County Washington/ Bay/ Jackson/ Wakulla/ Leon/ Hamilton/ Madison/ Lafavette/ Levy/ Marion/ Hernando Duval/ Nassua/ Clay Brevard Volusia/ Brevard/ Indian River/ St. Lucie/ Martin Santa Rosa Lee/ Collier	1,141 177,453 Rem. Acres 5,771 87,481 23,160 19,847 1,798 38,532	177,453 Cum. Acres ² 5,771 93,252 116,413 136,259 138,058 176,589	Low WP Priority ³ High High High High
15 Rank 1 2 3 4 5 6 7	Tiger / Little Tiger Island Subtotal: 15 Projects Partnerships & Regional Incentives Projects Florida's First Magnitude Springs Northeast Fla Timberlands & Watershed Reserve Brevard Coastal Scrub Ecosystem Indian River Lagoon Blueway Escribano Point Corkscrew Regional Ecosystem Watershed Clear Creek / Whiting Field	Nassau 9% of acreage on list County¹ Washington/ Bay/ Jackson/ Wakulla/ Leon/ Hamilton/ Madison/ Lafavette/ Levy/ Marion/ Hernando Duval/ Nassua/ Clay Brevard Volusia/ Brevard/ Indian River/ St. Lucie/ Martin Santa Rosa Lee/ Collier Santa Rosa	1,141 177,453 Rem. Acres 5,771 87,481 23,160 19,847 1,798 38,532 3,416	177,453 Cum. Acres ² 5,771 93,252 116,413 136,259 138,058 176,589 180,005	Low WP Priority ³ High High High High High High High Medium
15 Rank 1 2 3 4 5 6 7 8	Tiger / Little Tiger Island Subtotal: 15 Projects Partnerships & Regional Incentives Projects Florida's First Magnitude Springs Northeast Fla Timberlands & Watershed Reserve Brevard Coastal Scrub Ecosystem Indian River Lagoon Blueway Escribano Point Corkscrew Regional Ecosystem Watershed Clear Creek / Whiting Field Annutteliga Hammock BA	Nassau 9% of acreage on list County¹ Washington/ Bay/ Jackson/ Wakulla/ Leon/ Hamilton/ Madison/ Lafavette/ Levy/ Marion/ Hernando Duval/ Nassua/ Clay Brevard Volusia/ Brevard/ Indian River/ St. Lucie/ Martin Santa Rosa Lee/ Collier Santa Rosa Citrus/ Hernando	1,141 177,453 Rem. Acres 5,771 87,481 23,160 19,847 1,798 38,532 3,416 12,540	177,453 Cum. Acres ² 5,771 93,252 116,413 136,259 138,058 176,589 180,005 192,545	Low WP Priority ³ High High High High High High Medium Medium
15 Rank 1 2 33 4 5 6 7 8 9	Tiger / Little Tiger Island Subtotal: 15 Projects Partnerships & Regional Incentives Projects Florida's First Magnitude Springs Northeast Fla Timberlands & Watershed Reserve Brevard Coastal Scrub Ecosystem Indian River Lagoon Blueway Escribano Point Corkscrew Regional Ecosystem Watershed Clear Creek / Whiting Field Annutteliga Hammock BA Wakulla Springs Protection Zone	Nassau 9% of acreage on list County¹ Washington/ Bay/ Jackson/ Wakulla/ Leon/ Hamilton/ Madison/ Lafavette/ Levy/ Marion/ Hernando Duval/ Nassua/ Clay Brevard Volusia/ Brevard/ Indian River/ St. Lucie/ Martin Santa Rosa Lee/ Collier Santa Rosa Citrus/ Hernando Wakulla/ Leon	1,141 177,453 Rem. Acres 5,771 87,481 23,160 19,847 1,798 38,532 3,416 12,540 3,969	177,453 Cum. Acres ² 5,771 93,252 116,413 136,259 138,058 176,589 180,005 192,545 196,514	Low WP Priority ³ High High High High High High Medium Medium Medium
15 Rank 1 2 33 4 55 66 77 88 9 10	Tiger / Little Tiger Island Subtotal: 15 Projects Partnerships & Regional Incentives Projects Florida's First Magnitude Springs Northeast Fla Timberlands & Watershed Reserve Brevard Coastal Scrub Ecosystem Indian River Lagoon Blueway Escribano Point Corkscrew Regional Ecosystem Watershed Clear Creek / Whiting Field Annutteliga Hammock BA Wakulla Springs Protection Zone Volusia Conservation Corridor	Nassau 9% of acreage on list County¹ Washington/ Bay/ Jackson/ Wakulla/ Leon/ Hamilton/ Madison/ Lafavette/ Levy/ Marion/ Hernando Duval/ Nassua/ Clay Brevard Volusia/ Brevard/ Indian River/ St. Lucie/ Martin Santa Rosa Lee/ Collier Santa Rosa Citrus/ Hernando Wakulla/ Leon Volusia/ Flagler	1,141 177,453 Rem. Acres 5,771 87,481 23,160 19,847 1,798 38,532 3,416 12,540 3,969 22,418	177,453 Cum. Acres ² 5,771 93,252 116,413 136,259 138,058 176,589 180,005 192,545 196,514 218,932	Low WP Priority ³ High High High High High Medium Medium Medium Medium Medium
15 Rank 1 2 3 4 5 6 7 8 9 10 11	Tiger / Little Tiger Island Subtotal: 15 Projects Partnerships & Regional Incentives Projects Florida's First Magnitude Springs Northeast Fla Timberlands & Watershed Reserve Brevard Coastal Scrub Ecosystem Indian River Lagoon Blueway Escribano Point Corkscrew Regional Ecosystem Watershed Clear Creek / Whiting Field Annutteliga Hammock BA Wakulla Springs Protection Zone Volusia Conservation Corridor Green Swamp - Hilochee Corridor	Nassau 9% of acreage on list County¹ Washington/ Bay/ Jackson/ Wakulla/ Leon/ Hamilton/ Madison/ Lafavette/ Levy/ Marion/ Hernando Duval/ Nassua/ Clay Brevard Volusia/ Brevard/ Indian River/ St. Lucie/ Martin Santa Rosa Lee/ Collier Santa Rosa Citrus/ Hernando Wakulla/ Leon Volusia/ Flagler Lake/ Polk	1,141 177,453 Rem. Acres 5,771 87,481 23,160 19,847 1,798 38,532 3,416 12,540 3,969 22,418 55,894	177,453 Cum. Acres ² 5,771 93,252 116,413 136,259 138,058 176,589 180,005 192,545 196,514 218,932 274,826	Low WP Priority ³ High High High High High Medium Medium Medium Medium Medium Medium Medium Medium
15 Rank 1 2 3 4 5 6 7 8 9 10 11 12	Tiger / Little Tiger Island Subtotal: 15 Projects Partnerships & Regional Incentives Projects Florida's First Magnitude Springs Northeast Fla Timberlands & Watershed Reserve Brevard Coastal Scrub Ecosystem Indian River Lagoon Blueway Escribano Point Corkscrew Regional Ecosystem Watershed Clear Creek / Whiting Field Annutteliga Hammock BA Wakulla Springs Protection Zone Volusia Conservation Corridor Green Swamp - Hilochee Corridor Green Swamp - Hilochee Corridor	Nassau 9% of acreage on list County¹ Washington/ Bay/ Jackson/ Wakulla/ Leon/ Hamilton/ Madison/ Lafavette/ Levy/ Marion/ Hernando Duval/ Nassua/ Clay Brevard Volusia/ Brevard/ Indian River/ St. Lucie/ Martin Santa Rosa Lee/ Collier Santa Rosa Citrus/ Hernando Wakulla/ Leon Volusia/ Flagler Lake/ Polk Marion	1,141 177,453 Rem. Acres 5,771 87,481 23,160 19,847 1,798 38,532 3,416 12,540 3,969 22,418 55,894 19,549	177,453 Cum. Acres ² 5,771 93,252 116,413 136,259 138,058 176,589 180,005 192,545 196,514 218,932 274,826 294,375	Low WP Priority ³ High High High High High Medium
15 Rank 1 2 3 4 5 6 7 8 9 10 11 12 13	Tiger / Little Tiger Island Subtotal: 15 Projects Partnerships & Regional Incentives Projects Florida's First Magnitude Springs Northeast Fla Timberlands & Watershed Reserve Brevard Coastal Scrub Ecosystem Indian River Lagoon Blueway Escribano Point Corkscrew Regional Ecosystem Watershed Clear Creek / Whiting Field Annutteliga Hammock BA Wakulla Springs Protection Zone Volusia Conservation Corridor Green Swamp - Hilochee Corridor Green Swamp - Hilochee Corridor Flagler County Blueway BA	Nassau 9% of acreage on list County¹ Washington/ Bay/ Jackson/ Wakulla/ Leon/ Hamilton/ Madison/ Lafavette/ Levy/ Marion/ Hernando Duval/ Nassua/ Clay Brevard Volusia/ Brevard/ Indian River/ St. Lucie/ Martin Santa Rosa Lee/ Collier Santa Rosa Citrus/ Hernando Wakulla/ Leon Volusia/ Flagler Lake/ Polk Marion Flagler/ Volusia	1,141 177,453 Rem. Acres 5,771 87,481 23,160 19,847 1,798 38,532 3,416 12,540 3,969 22,418 55,894 19,549 4,082	177,453 Cum. Acres ² 5,771 93,252 116,413 136,259 138,058 176,589 180,005 192,545 196,514 218,932 274,826 294,375 298,458	Low WP Priority ³ High High High High High Medium
15 Rank 1 2 3 4 5 6 7 8 9 10 11 12 13 14	Tiger / Little Tiger Island Subtotal: 15 Projects Partnerships & Regional Incentives Projects Florida's First Magnitude Springs Northeast Fla Timberlands & Watershed Reserve Brevard Coastal Scrub Ecosystem Indian River Lagoon Blueway Escribano Point Corkscrew Regional Ecosystem Watershed Clear Creek / Whiting Field Annutteliga Hammock BA Wakulla Springs Protection Zone Volusia Conservation Corridor Green Swamp - Hilochee Corridor RP Heather Island / Oklawaha River Flagler County Blueway BA Dade County Archipelago	Nassau 9% of acreage on list County¹ Washington/ Bay/ Jackson/ Wakulla/ Leon/ Hamilton/ Madison/ Lafavette/ Levy/ Marion/ Hernando Duval/ Nassua/ Clay Brevard Volusia/ Brevard/ Indian River/ St. Lucie/ Martin Santa Rosa Lee/ Collier Santa Rosa Citrus/ Hernando Wakulla/ Leon Volusia/ Flagler Lake/ Polk Marion Flagler/ Volusia Miami-Dade	1,141 177,453 Rem. Acres 5,771 87,481 23,160 19,847 1,798 38,532 3,416 12,540 3,969 22,418 55,894 19,549 4,082 311	177,453 Cum. Acres ² 5,771 93,252 116,413 136,259 138,058 176,589 180,005 192,545 196,514 218,932 274,826 294,375 298,458 298,768	Low WP Priority ³ High High High High High Medium
15 Rank 1 2 3 4 5 6 7 8 9 10 11 12 13 14 15	Tiger / Little Tiger Island Subtotal: 15 Projects Partnerships & Regional Incentives Projects Florida's First Magnitude Springs Northeast Fla Timberlands & Watershed Reserve Brevard Coastal Scrub Ecosystem Indian River Lagoon Blueway Escribano Point Corkscrew Regional Ecosystem Watershed Clear Creek / Whiting Field Annutteliga Hammock BA Wakulla Springs Protection Zone Volusia Conservation Corridor Green Swamp - Hilochee Corridor RP Heather Island / Oklawaha River Flagler County Blueway BA Dade County Archipelago Watermelon Pond	Nassau 9% of acreage on list County¹ Washington/ Bay/ Jackson/ Wakulla/ Leon/ Hamilton/ Madison/ Lafavette/ Levy/ Marion/ Hernando Duval/ Nassua/ Clay Brevard Volusia/ Brevard/ Indian River/ St. Lucie/ Martin Santa Rosa Lee/ Collier Santa Rosa Citrus/ Hernando Wakulla/ Leon Volusia/ Flagler Lake/ Polk Marion Flagler/ Volusia Miami-Dade Levy/ Alachua	1,141 177,453 Rem. Acres 5,771 87,481 23,160 19,847 1,798 38,532 3,416 12,540 3,969 22,418 55,894 19,549 4,082 311 5,933	177,453 Cum. Acres ² 5,771 93,252 116,413 136,259 138,058 176,589 180,005 192,545 196,514 218,932 274,826 294,375 298,458 298,768 304,701	Low WP Priority ³ High High High High High/Med Medium
15 Rank 1 2 3 4 5 6 7 8 9 10 11 12 13 14 15 16	Tiger / Little Tiger Island Subtotal: 15 Projects Partnerships & Regional Incentives Projects Florida's First Magnitude Springs Northeast Fla Timberlands & Watershed Reserve Brevard Coastal Scrub Ecosystem Indian River Lagoon Blueway Escribano Point Corkscrew Regional Ecosystem Watershed Clear Creek / Whiting Field Annutteliga Hammock BA Wakulla Springs Protection Zone Volusia Conservation Corridor Green Swamp - Hilochee Corridor RP Heather Island / Oklawaha River Flagler County Blueway BA Dade County Archipelago Watermelon Pond Charlotte Harbor Flatwoods	Nassau 9% of acreage on list County¹ Washington/ Bay/ Jackson/ Wakulla/ Leon/ Hamilton/ Madison/ Lafavette/ Levy/ Marion/ Hernando Duval/ Nassua/ Clay Brevard Volusia/ Brevard/ Indian River/ St. Lucie/ Martin Santa Rosa Lee/ Collier Santa Rosa Citrus/ Hernando Wakulla/ Leon Volusia/ Flagler Lake/ Polk Marion Flagler/ Volusia Miami-Dade Levy/ Alachua Charlotte/ Lee	1,141 177,453 Rem. Acres 5,771 87,481 23,160 19,847 1,798 38,532 3,416 12,540 3,969 22,418 55,894 19,549 4,082 311 5,933 3,906	177,453 Cum. Acres ² 5,771 93,252 116,413 136,259 138,058 176,589 180,005 192,545 196,514 218,932 274,826 294,375 298,458 298,768 304,701 308,607	Low WP Priority ³ High High High High High/Med Medium
15 Rank 1 2 3 4 5 6 7 8 9 10 11 12 13 14 15 16 17	Tiger / Little Tiger Island Subtotal: 15 Projects Partnerships & Regional Incentives Projects Florida's First Magnitude Springs Northeast Fla Timberlands & Watershed Reserve Brevard Coastal Scrub Ecosystem Indian River Lagoon Blueway Escribano Point Corkscrew Regional Ecosystem Watershed Clear Creek / Whiting Field Annutteliga Hammock BA Wakulla Springs Protection Zone Volusia Conservation Corridor Green Swamp - Hilochee Corridor RP Heather Island / Oklawaha River Flagler County Blueway BA Dade County Archipelago Watermelon Pond Charlotte Harbor Flatwoods Middle Chipola River	Nassau 9% of acreage on list County¹ Washington/ Bay/ Jackson/ Wakulla/ Leon/ Hamilton/ Madison/ Lafavette/ Levy/ Marion/ Hernando Duval/ Nassua/ Clay Brevard Volusia/ Brevard/ Indian River/ St. Lucie/ Martin Santa Rosa Lee/ Collier Santa Rosa Citrus/ Hernando Wakulla/ Leon Volusia/ Flagler Lake/ Polk Marion Flagler/ Volusia Miami-Dade Levy/ Alachua Charlotte/ Lee Jackson/ Calhoun	1,141 177,453 Rem. Acres 5,771 87,481 23,160 19,847 1,798 38,532 3,416 12,540 3,969 22,418 55,894 19,549 4,082 311 5,933 3,906 11,877	177,453 Cum. Acres ² 5,771 93,252 116,413 136,259 138,058 176,589 180,005 192,545 196,514 218,932 274,826 294,375 298,458 298,768 304,701 308,607 320,484	Low WP Priority ³ High High High High High/Med Medium
15 Rank 1 2 3 4 5 6 7 8 9 10 11 12 13 14 15 16 17 18	Tiger / Little Tiger Island Subtotal: 15 Projects Partnerships & Regional Incentives Projects Florida's First Magnitude Springs Northeast Fla Timberlands & Watershed Reserve Brevard Coastal Scrub Ecosystem Indian River Lagoon Blueway Escribano Point Corkscrew Regional Ecosystem Watershed Clear Creek / Whiting Field Annutteliga Hammock BA Wakulla Springs Protection Zone Volusia Conservation Corridor Green Swamp - Hilochee Corridor RP Heather Island / Oklawaha River Flagler County Blueway BA Dade County Archipelago Watermelon Pond Charlotte Harbor Flatwoods Middle Chipola River Catfish Creek	Nassau 9% of acreage on list County¹ Washington/ Bay/ Jackson/ Wakulla/ Leon/ Hamilton/ Madison/ Lafavette/ Levy/ Marion/ Hernando Duval/ Nassua/ Clay Brevard Volusia/ Brevard/ Indian River/ St. Lucie/ Martin Santa Rosa Lee/ Collier Santa Rosa Citrus/ Hernando Wakulla/ Leon Volusia/ Flagler Lake/ Polk Marion Flagler/ Volusia Miami-Dade Levy/ Alachua Charlotte/ Lee Jackson/ Calhoun Polk	1,141 177,453 Rem. Acres 5,771 87,481 23,160 19,847 1,798 38,532 3,416 12,540 3,969 22,418 55,894 19,549 4,082 311 5,933 3,906 11,877 9,162	177,453 Cum. Acres ² 5,771 93,252 116,413 136,259 138,058 176,589 180,005 192,545 196,514 218,932 274,826 294,375 298,458 298,768 304,701 308,607 320,484 329,646	Low WP Priority ³ High High High High High/Med Medium
15 Rank 1 2 3 4 5 6 7 8 9 10 11 12 13 14 15 16 17 18 19	Tiger / Little Tiger Island Subtotal: 15 Projects Partnerships & Regional Incentives Projects Florida's First Magnitude Springs Northeast Fla Timberlands & Watershed Reserve Brevard Coastal Scrub Ecosystem Indian River Lagoon Blueway Escribano Point Corkscrew Regional Ecosystem Watershed Clear Creek / Whiting Field Annutteliga Hammock BA Wakulla Springs Protection Zone Volusia Conservation Corridor Green Swamp - Hilochee Corridor RP Heather Island / Oklawaha River Flagler County Blueway BA Dade County Archipelago Watermelon Pond Charlotte Harbor Flatwoods Middle Chipola River Catfish Creek Green Swamp - Withlacoochee River Headwaters RP	Nassau 9% of acreage on list County¹ Washington/ Bay/ Jackson/ Wakulla/ Leon/ Hamilton/ Madison/ Lafavette/ Levy/ Marion/ Hernando Duval/ Nassua/ Clay Brevard Volusia/ Brevard/ Indian River/ St. Lucie/ Martin Santa Rosa Lee/ Collier Santa Rosa Citrus/ Hernando Wakulla/ Leon Volusia/ Flagler Lake/ Polk Marion Flagler/ Volusia Miami-Dade Levy/ Alachua Charlotte/ Lee Jackson/ Calhoun Polk Lake/ Pasco/ Polk	1,141 177,453 Rem. Acres 5,771 87,481 23,160 19,847 1,798 38,532 3,416 12,540 3,969 22,418 55,894 19,549 4,082 311 5,933 3,906 11,877 9,162 52,115	177,453 Cum. Acres ² 5,771 93,252 116,413 136,259 138,058 176,589 180,005 192,545 196,514 218,932 274,826 294,375 298,458 298,768 304,701 308,607 320,484 329,646 381,761	Low WP Priority ³ High High High High High/Med Medium
15 Rank 1 2 3 4 5 6 7 8 9 10 11 12 13 14 15 16 17 18 19 20	Tiger / Little Tiger Island Subtotal: 15 Projects Partnerships & Regional Incentives Projects Florida's First Magnitude Springs Northeast Fla Timberlands & Watershed Reserve Brevard Coastal Scrub Ecosystem Indian River Lagoon Blueway Escribano Point Corkscrew Regional Ecosystem Watershed Clear Creek / Whiting Field Annutteliga Hammock BA Wakulla Springs Protection Zone Volusia Conservation Corridor Green Swamp - Hilochee Corridor RP Heather Island / Oklawaha River Flagler County Blueway BA Dade County Archipelago Watermelon Pond Charlotte Harbor Flatwoods Middle Chipola River Catfish Creek Green Swamp - Withlacoochee River Headwaters RP Atlantic Ridge Ecosystem	Nassau 9% of acreage on list County¹ Washington/ Bay/ Jackson/ Wakulla/ Leon/ Hamilton/ Madison/ Lafavette/ Levy/ Marion/ Hernando Duval/ Nassua/ Clay Brevard Volusia/ Brevard/ Indian River/ St. Lucie/ Martin Santa Rosa Lee/ Collier Santa Rosa Citrus/ Hernando Wakulla/ Leon Volusia/ Flagler Lake/ Polk Marion Flagler/ Volusia Miami-Dade Levy/ Alachua Charlotte/ Lee Jackson/ Calhoun Polk Lake/ Pasco/ Polk Martin	1,141 177,453 Rem. Acres 5,771 87,481 23,160 19,847 1,798 38,532 3,416 12,540 3,969 22,418 55,894 19,549 4,082 311 5,933 3,906 11,877 9,162 52,115 8,043	177,453 Cum. Acres ² 5,771 93,252 116,413 136,259 138,058 176,589 180,005 192,545 196,514 218,932 274,826 294,375 298,458 298,768 304,701 308,607 320,484 329,646 381,761 389,804	Low WP Priority ³ High High High High High High/Med Medium
15 Rank 1 2 3 4 5 6 7 8 9 10 11 12 13 14 15 16 17 18 19 20 21	Tiger / Little Tiger Island Subtotal: 15 Projects Partnerships & Regional Incentives Projects Florida's First Magnitude Springs Northeast Fla Timberlands & Watershed Reserve Brevard Coastal Scrub Ecosystem Indian River Lagoon Blueway Escribano Point Corkscrew Regional Ecosystem Watershed Clear Creek / Whiting Field Annutteliga Hammock BA Wakulla Springs Protection Zone Volusia Conservation Corridor Green Swamp - Hilochee Corridor RP Heather Island / Oklawaha River Flagler County Blueway BA Dade County Archipelago Watermelon Pond Charlotte Harbor Flatwoods Middle Chipola River Catfish Creek Green Swamp - Withlacoochee River Headwaters RP Atlantic Ridge Ecosystem Lake Santa Fe	Nassau 9% of acreage on list County¹ Washington/ Bay/ Jackson/ Wakulla/ Leon/ Hamilton/ Madison/ Lafavette/ Levy/ Marion/ Hernando Duval/ Nassua/ Clay Brevard Volusia/ Brevard/ Indian River/ St. Lucie/ Martin Santa Rosa Lee/ Collier Santa Rosa Citrus/ Hernando Wakulla/ Leon Volusia/ Flagler Lake/ Polk Marion Flagler/ Volusia Miami-Dade Levy/ Alachua Charlotte/ Lee Jackson/ Calhoun Polk Lake/ Pasco/ Polk Martin Alachua/ Bradford	1,141 177,453 Rem. Acres 5,771 87,481 23,160 19,847 1,798 38,532 3,416 12,540 3,969 22,418 55,894 19,549 4,082 311 5,933 3,906 11,877 9,162 52,115 8,043 9,785	177,453 Cum. Acres ² 5,771 93,252 116,413 136,259 138,058 176,589 180,005 192,545 196,514 218,932 274,826 294,375 298,458 298,768 304,701 308,607 320,484 329,646 381,761 389,804 399,589	Low WP Priority ³ High High High High High/Med Medium
15 Rank 1 2 3 4 5 6 7 8 9 10 11 12 13 14 15 16 17 18 19 20 21 22	Tiger / Little Tiger Island Subtotal: 15 Projects Partnerships & Regional Incentives Projects Florida's First Magnitude Springs Northeast Fla Timberlands & Watershed Reserve Brevard Coastal Scrub Ecosystem Indian River Lagoon Blueway Escribano Point Corkscrew Regional Ecosystem Watershed Clear Creek / Whiting Field Annutteliga Hammock BA Wakulla Springs Protection Zone Volusia Conservation Corridor Green Swamp - Hilochee Corridor RP Heather Island / Oklawaha River Flagler County Blueway BA Dade County Archipelago Watermelon Pond Charlotte Harbor Flatwoods Middle Chipola River Catfish Creek Green Swamp - Withlacoochee River Headwaters RP Atlantic Ridge Ecosystem Lake Santa Fe Pal - Mar	Nassau 9% of acreage on list County¹ Washington/ Bay/ Jackson/ Wakulla/ Leon/ Hamilton/ Madison/ Lafavette/ Levy/ Marion/ Hernando Duval/ Nassua/ Clay Brevard Volusia/ Brevard/ Indian River/ St. Lucie/ Martin Santa Rosa Lee/ Collier Santa Rosa Citrus/ Hernando Wakulla/ Leon Volusia/ Flagler Lake/ Polk Marion Flagler/ Volusia Miami-Dade Levy/ Alachua Charlotte/ Lee Jackson/ Calhoun Polk Lake/ Pasco/ Polk Martin Alachua/ Bradford Palm Beach/ Martin	1,141 177,453 Rem. Acres 5,771 87,481 23,160 19,847 1,798 38,532 3,416 12,540 3,969 22,418 55,894 19,549 4,082 311 5,933 3,906 11,877 9,162 52,115 8,043 9,785 9,954	177,453 Cum. Acres ² 5,771 93,252 116,413 136,259 138,058 176,589 180,005 192,545 196,514 218,932 274,826 294,375 298,458 298,768 304,701 308,607 320,484 329,646 381,761 389,804 399,589 409,543	Low WP Priority ³ High High High High High High/Med Medium Low Low Low Low Low
15 Rank 1 2 3 4 5 6 7 8 9 10 11 12 13 14 15 16 17 18 19 20 21 22 23	Tiger / Little Tiger Island Subtotal: 15 Projects Partnerships & Regional Incentives Projects Florida's First Magnitude Springs Northeast Fla Timberlands & Watershed Reserve Brevard Coastal Scrub Ecosystem Indian River Lagoon Blueway Escribano Point Corkscrew Regional Ecosystem Watershed Clear Creek / Whiting Field Annutteliga Hammock BA Wakulla Springs Protection Zone Volusia Conservation Corridor Green Swamp - Hilochee Corridor RP Heather Island / Oklawaha River Flagler County Blueway BA Dade County Archipelago Watermelon Pond Charlotte Harbor Flatwoods Middle Chipola River Catfish Creek Green Swamp - Withlacoochee River Headwaters RP Atlantic Ridge Ecosystem Lake Santa Fe Pal - Mar Rainbow River Corridor	Nassau 9% of acreage on list County¹ Washington/ Bay/ Jackson/ Wakulla/ Leon/ Hamilton/ Madison/ Lafavette/ Levy/ Marion/ Hernando Duval/ Nassua/ Clay Brevard Volusia/ Brevard/ Indian River/ St. Lucie/ Martin Santa Rosa Lee/ Collier Santa Rosa Citrus/ Hernando Wakulla/ Leon Volusia/ Flagler Lake/ Polk Marion Flagler/ Volusia Miami-Dade Levy/ Alachua Charlotte/ Lee Jackson/ Calhoun Polk Lake/ Pasco/ Polk Martin Alachua/ Bradford Palm Beach/ Martin Marion/ Citrus	1,141 177,453 Rem. Acres 5,771 87,481 23,160 19,847 1,798 38,532 3,416 12,540 3,969 22,418 55,894 19,549 4,082 311 5,933 3,906 11,877 9,162 52,115 8,043 9,785 9,954 1,138	177,453 Cum. Acres ² 5,771 93,252 116,413 136,259 138,058 176,589 180,005 192,545 196,514 218,932 274,826 294,375 298,458 298,768 304,701 308,607 320,484 329,646 381,761 389,804 399,589 409,543 410,680	Low WP Priority ³ High High High High High/Med Medium Medium
15 Rank 1 2 3 4 5 6 7 8 9 10 11 12 13 14 15 16 17 18 19 20 21 22 23 24	Tiger / Little Tiger Island Subtotal: 15 Projects Partnerships & Regional Incentives Projects Florida's First Magnitude Springs Northeast Fla Timberlands & Watershed Reserve Brevard Coastal Scrub Ecosystem Indian River Lagoon Blueway Escribano Point Corkscrew Regional Ecosystem Watershed Clear Creek / Whiting Field Annutteliga Hammock BA Wakulla Springs Protection Zone Volusia Conservation Corridor Green Swamp - Hilochee Corridor RP Heather Island / Oklawaha River Flagler County Blueway BA Dade County Archipelago Watermelon Pond Charlotte Harbor Flatwoods Middle Chipola River Catfish Creek Green Swamp - Withlacoochee River Headwaters RP Atlantic Ridge Ecosystem Lake Santa Fe Pal - Mar Rainbow River Corridor Crossbar / Al Bar Ranch	Nassau 9% of acreage on list County¹ Washington/ Bay/ Jackson/ Wakulla/ Leon/ Hamilton/ Madison/ Lafavette/ Levy/ Marion/ Hernando Duval/ Nassua/ Clay Brevard Volusia/ Brevard/ Indian River/ St. Lucie/ Martin Santa Rosa Lee/ Collier Santa Rosa Citrus/ Hernando Wakulla/ Leon Volusia/ Flagler Lake/ Polk Marion Flagler/ Volusia Miami-Dade Levy/ Alachua Charlotte/ Lee Jackson/ Calhoun Polk Lake/ Pasco/ Polk Martin Alachua/ Bradford Palm Beach/ Martin Marion/ Citrus Pasco	1,141 177,453 Rem. Acres 5,771 87,481 23,160 19,847 1,798 38,532 3,416 12,540 3,969 22,418 55,894 19,549 4,082 311 5,933 3,906 11,877 9,162 52,115 8,043 9,785 9,954 1,138 12,371	177,453 Cum. Acres ² 5,771 93,252 116,413 136,259 138,058 176,589 180,005 192,545 196,514 218,932 274,826 294,375 298,458 298,768 304,701 308,607 320,484 329,646 381,761 389,804 399,589 409,543 410,680 423,051	Low WP Priority ³ High High High High High/Med Medium Low
15 Rank 1 2 3 4 5 6 7 8 9 10 11 12 13 14 15 16 17 18 19 20 21 22 23 24 25	Tiger / Little Tiger Island Subtotal: 15 Projects Partnerships & Regional Incentives Projects Florida's First Magnitude Springs Northeast Fla Timberlands & Watershed Reserve Brevard Coastal Scrub Ecosystem Indian River Lagoon Blueway Escribano Point Corkscrew Regional Ecosystem Watershed Clear Creek / Whiting Field Annutteliga Hammock BA Wakulla Springs Protection Zone Volusia Conservation Corridor Green Swamp - Hilochee Corridor RP Heather Island / Oklawaha River Flagler County Blueway BA Dade County Archipelago Watermelon Pond Charlotte Harbor Flatwoods Middle Chipola River Catfish Creek Green Swamp - Withlacoochee River Headwaters RP Atlantic Ridge Ecosystem Lake Santa Fe Pal - Mar Rainbow River Corridor	Nassau 9% of acreage on list County¹ Washington/ Bay/ Jackson/ Wakulla/ Leon/ Hamilton/ Madison/ Lafavette/ Levy/ Marion/ Hernando Duval/ Nassua/ Clay Brevard Volusia/ Brevard/ Indian River/ St. Lucie/ Martin Santa Rosa Lee/ Collier Santa Rosa Citrus/ Hernando Wakulla/ Leon Volusia/ Flagler Lake/ Polk Marion Flagler/ Volusia Miami-Dade Levy/ Alachua Charlotte/ Lee Jackson/ Calhoun Polk Lake/ Pasco/ Polk Martin Alachua/ Bradford Palm Beach/ Martin Marion/ Citrus	1,141 177,453 Rem. Acres 5,771 87,481 23,160 19,847 1,798 38,532 3,416 12,540 3,969 22,418 55,894 19,549 4,082 311 5,933 3,906 11,877 9,162 52,115 8,043 9,785 9,954 1,138 12,371 14,495	177,453 Cum. Acres ² 5,771 93,252 116,413 136,259 138,058 176,589 180,005 192,545 196,514 218,932 274,826 294,375 298,458 298,768 304,701 308,607 320,484 329,646 381,761 389,804 399,589 409,543 410,680	Low WP Priority ³ High High High High High/Med Medium Medium

27 Baldwin Bay / St. Marys River	Duval/ Nassau	9,129	457,525	Low
28 Lafayette Forest	Lafayette	10,261	467,787	Low
29 Carr Farm / Price's Scrub	Marion/ Alachua	305	468,091	Low
30 Hall Ranch	Charlotte	8,519	476,610	Low
31 Florida National Scenic Trail	Columbia	7	476,617	Low
Subtotal: 31 Projects	24% of acreage on list	476,617		

Rank	Less-Than-Fee Projects	County 1	Rem. Acres	Cum. Acres ²	WP Priority ³
1	Adams Ranch	Osceola	10.340	10,340	Hiah
	Fisheating Creek Ecosystem	Glades/ Highlands	108,904	119,244	High
	Seven Runs Creek	Walton	23,869	143,114	High
	Ochlockonee River Conservation Area	Gadsden/ Leon	3,269	146,383	High
	Ayavalla Plantation	Leon	6,081	152,464	High
	Lower Suwannee River and Gulf Watershed	Dixie	46,461	198.926	High/Med
	Myakka Ranchlands	Sarasota	11,239	210,165	Medium
	Big Bend Swamp / Holopaw Ranch	Osceola	50,480	260,645	Medium
	Tiger Cattle Company Ranch	Okeechobee	2.229	262.874	Medium
	Clay Ranch	Putnam	2,460	265,333	Medium
	Ranch Reserve	Osceola	12,592	277,925	Medium
	Gulf Hammock	Levv	25,611	303,536	Medium
	Green Swamp - Pine Island Recharge Area RP	Lake	30,485	334,021	Med/Low
	Raiford - Osceola Greenway	Baker/ Union	67,673	401,693	Low
		Polk	·		
	Green Swamp - Peace River Headwaters RP		23,719	425,412	Low
	Hosford Chapman's Rhododendron Protection Zone	Gadsden/ Liberty	6,921	432,334	Low
	Mill Creek	Marion	12,293	444,626	Low
	Lower Perdido River Buffer	Escambia	2,356	446,982	Low
	Peace River Refuge	Desoto	3,846	450,828	Low
	Maytown Flatwoods	Brevard	7,187	458,014	Low
	Old Town Creek Watershed	Hardee/ Polk	7,303	465,317	Low
	Little River Conservation Area	Gadsden	2,057	467,375	Low
_	San Felasco Conservation Corridor	Alachua	376	467,750	Low
	Horse Creek Ranch	DeSoto/ Hardee	16,316	484,066	Low
	Suwannee County Preservation	Suwannee	1,254	485,320	Low
	,				
26	West Aucilla River Buffer	Jefferson	721	486,041	Low
26	Millstone Plantation	Leon	56	486,041 486,097	Low
26 27	Millstone Plantation Subtotal: 27 Projects	Leon 25% of acreage on list	56 486,097	486,097	Low
26 27 Rank	Millstone Plantation Subtotal: 27 Projects Critical Natural Lands Projects	Leon	56 486,097		Low
26 27 Rank	Millstone Plantation Subtotal: 27 Projects Critical Natural Lands Projects	Leon 25% of acreage on list	56 486,097	486,097	Low
26 27 Rank 1	Millstone Plantation Subtotal: 27 Projects	Leon 25% of acreage on list County ¹	56 486,097 Rem. Acres	486,097 Cum. Acres ²	Low WP Priority ³
26 27 Rank 1	Millstone Plantation Subtotal: 27 Projects Critical Natural Lands Projects Lake Wales Ridge Ecosystem BA	Leon 25% of acreage on list County ¹ Lake/ Osceola/ Highlands/ Polk	56 486,097 Rem. Acres 24,237	486,097 Cum. Acres ² 24,237	Low WP Priority ³ High
26 27 Rank 1 2	Millstone Plantation Subtotal: 27 Projects Critical Natural Lands Projects Lake Wales Ridge Ecosystem BA Bombing Range Ridge	Leon 25% of acreage on list County 1 Lake/ Osceola/ Highlands/ Polk Polk/ Highlands/ Osceola	56 486,097 Rem. Acres 24,237 32,717	486,097 Cum. Acres ² 24,237 56,953	Low WP Priority ³ High High
26 27 Rank 1 2 3	Millstone Plantation Subtotal: 27 Projects Critical Natural Lands Projects Lake Wales Ridge Ecosystem BA Bombing Range Ridge Wekiva - Ocala Greenway	Leon 25% of acreage on list County Lake/ Osceola/ Highlands/ Polk Polk/ Highlands/ Osceola Lake/ Orange/ Seminole/ Volusia	56 486,097 Rem. Acres 24,237 32,717 25,488	486,097 Cum. Acres ² 24,237 56,953 82,441	Low WP Priority ³ High High High
26 27 Rank 1 2 3 4	Millstone Plantation Subtotal: 27 Projects Critical Natural Lands Projects Lake Wales Ridge Ecosystem BA Bombing Range Ridge Wekiva - Ocala Greenway Apalachicola River	Leon 25% of acreage on list County Lake/ Osceola/ Highlands/ Polk Polk/ Highlands/ Osceola Lake/ Orange/ Seminole/ Volusia Jackson/ Gadsden/ Liberty/ Calhoun	56 486,097 Rem. Acres 24,237 32,717 25,488 11,214	486,097 Cum. Acres ² 24,237 56,953 82,441 93,655	WP Priority ³ High High High High High
26 27 Rank 1 2 3 4 5 6 7	Millstone Plantation Subtotal: 27 Projects Critical Natural Lands Projects Lake Wales Ridge Ecosystem BA Bombing Range Ridge Wekiva - Ocala Greenway Apalachicola River Panther Glades Wacissa / Aucilla River Sinks Triple Diamond	Leon 25% of acreage on list County Lake/ Osceola/ Highlands/ Polk Polk/ Highlands/ Osceola Lake/ Orange/ Seminole/ Volusia Jackson/ Gadsden/ Liberty/ Calhoun Hendry	56 486,097 Rem. Acres 24,237 32,717 25,488 11,214 40,634	486,097 Cum. Acres ² 24,237 56,953 82,441 93,655 134,289	Low WP Priority ³ High High High High High High
26 27 Rank 1 2 3 4 5 6 7	Millstone Plantation Subtotal: 27 Projects Critical Natural Lands Projects Lake Wales Ridge Ecosystem BA Bombing Range Ridge Wekiva - Ocala Greenway Apalachicola River Panther Glades Wacissa / Aucilla River Sinks	Leon 25% of acreage on list County Lake/ Osceola/ Highlands/ Polk Polk/ Highlands/ Osceola Lake/ Orange/ Seminole/ Volusia Jackson/ Gadsden/ Liberty/ Calhoun Hendry Jefferson/ Taylor	56 486,097 Rem. Acres 24,237 32,717 25,488 11,214 40,634 9,897	486,097 Cum. Acres ² 24,237 56,953 82,441 93,655 134,289 144,186	Low WP Priority ³ High High High High High High High High
26 27 Rank 1 2 3 4 5 6 7 8	Millstone Plantation Subtotal: 27 Projects Critical Natural Lands Projects Lake Wales Ridge Ecosystem BA Bombing Range Ridge Wekiva - Ocala Greenway Apalachicola River Panther Glades Wacissa / Aucilla River Sinks Triple Diamond	Leon 25% of acreage on list County Lake/ Osceola/ Highlands/ Polk Polk/ Highlands/ Osceola Lake/ Orange/ Seminole/ Volusia Jackson/ Gadsden/ Liberty/ Calhoun Hendry Jefferson/ Taylor Okeechobee	56 486,097 Rem. Acres 24,237 32,717 25,488 11,214 40,634 9,897 7,997	486,097 Cum. Acres² 24,237 56,953 82,441 93,655 134,289 144,186 152,184	Low WP Priority ³ High High High High High High High High
26 27 Rank 1 2 3 4 5 6 7 8	Millstone Plantation Subtotal: 27 Projects Critical Natural Lands Projects Lake Wales Ridge Ecosystem BA Bombing Range Ridge Wekiva - Ocala Greenway Apalachicola River Panther Glades Wacissa / Aucilla River Sinks Triple Diamond Upper St. Marks River Corridor Belle Meade	Leon 25% of acreage on list County 1 Lake/ Osceola/ Highlands/ Polk Polk/ Highlands/ Osceola Lake/ Orange/ Seminole/ Volusia Jackson/ Gadsden/ Liberty/ Calhoun Hendry Jefferson/ Taylor Okeechobee Leon/ Jefferson/ Wakulla	56 486,097 Rem. Acres 24,237 32,717 25,488 11,214 40,634 9,897 7,997 11,025	486,097 Cum. Acres ² 24,237 56,953 82,441 93,655 134,289 144,186 152,184 163,208	Low WP Priority ³ High High High High High High High High
26 27 Rank 1 2 3 4 5 6 7 8 9	Millstone Plantation Subtotal: 27 Projects Critical Natural Lands Projects Lake Wales Ridge Ecosystem BA Bombing Range Ridge Wekiva - Ocala Greenway Apalachicola River Panther Glades Wacissa / Aucilla River Sinks Triple Diamond Upper St. Marks River Corridor Belle Meade Etoniah / Cross Florida Greenway	Leon 25% of acreage on list County 1 Lake/ Osceola/ Highlands/ Polk Polk/ Highlands/ Osceola Lake/ Orange/ Seminole/ Volusia Jackson/ Gadsden/ Liberty/ Calhoun Hendry Jefferson/ Taylor Okeechobee Leon/ Jefferson/ Wakulla Collier Clay/ Putnam/ Marion	56 486,097 Rem. Acres 24,237 32,717 25,488 11,214 40,634 9,897 7,997 11,025 7,336 66,302	486,097 Cum. Acres² 24,237 56,953 82,441 93,655 134,289 144,186 152,184 163,208 170,545	Low WP Priority ³ High High High High High High High High
26 27 Rank 1 2 3 4 5 6 7 8 9 10	Millstone Plantation Subtotal: 27 Projects Critical Natural Lands Projects Lake Wales Ridge Ecosystem BA Bombing Range Ridge Wekiva - Ocala Greenway Apalachicola River Panther Glades Wacissa / Aucilla River Sinks Triple Diamond Upper St. Marks River Corridor Belle Meade Etoniah / Cross Florida Greenway Longleaf Pine Ecosystem	Leon 25% of acreage on list County¹ Lake/ Osceola/ Highlands/ Polk Polk/ Highlands/ Osceola Lake/ Orange/ Seminole/ Volusia Jackson/ Gadsden/ Liberty/ Calhoun Hendry Jefferson/ Taylor Okeechobee Leon/ Jefferson/ Wakulla Collier Clay/ Putnam/ Marion Gilchrist/ Volusia/ Marion	56 486,097 Rem. Acres 24,237 32,717 25,488 11,214 40,634 9,897 7,997 11,025 7,336 66,302 9,693	486,097 Cum. Acres² 24,237 56,953 82,441 93,655 134,289 144,186 152,184 163,208 170,545 236,847 246,540	Low WP Priority ³ High High High High High High High High
266 277 Rank 1 2 3 3 4 5 6 7 8 9 1 1 1 1 1 1 1 1 1 1 1 1 1 1 1 1 1 1	Millstone Plantation Subtotal: 27 Projects Critical Natural Lands Projects Lake Wales Ridge Ecosystem BA Bombing Range Ridge Wekiva - Ocala Greenway Apalachicola River Panther Glades Wacissa / Aucilla River Sinks Triple Diamond Upper St. Marks River Corridor Belle Meade Etoniah / Cross Florida Greenway Longleaf Pine Ecosystem Caloosahatchee Ecoscape	Leon 25% of acreage on list County 1 Lake/ Osceola/ Highlands/ Polk Polk/ Highlands/ Osceola Lake/ Orange/ Seminole/ Volusia Jackson/ Gadsden/ Liberty/ Calhoun Hendry Jefferson/ Taylor Okeechobee Leon/ Jefferson/ Wakulla Collier Clay/ Putnam/ Marion Gilchrist/ Volusia/ Marion Hendry/ Glades	56 486,097 Rem. Acres 24,237 32,717 25,488 11,214 40,634 9,897 7,997 11,025 7,336 66,302 9,693 13,515	486,097 Cum. Acres² 24,237 56,953 82,441 93,655 134,289 144,186 152,184 163,208 170,545 236,847 246,540 260,055	Low WP Priority ³ High High High High High High High High
26 27 Rank 1 22 33 44 55 66 77 88 99 10 11 122 133	Millstone Plantation Subtotal: 27 Projects Critical Natural Lands Projects Lake Wales Ridge Ecosystem BA Bombing Range Ridge Wekiva - Ocala Greenway Apalachicola River Panther Glades Wacissa / Aucilla River Sinks Triple Diamond Upper St. Marks River Corridor Belle Meade Etoniah / Cross Florida Greenway Longleaf Pine Ecosystem Caloosahatchee Ecoscape Pine Island Slough Ecosystem	Leon 25% of acreage on list County 1 Lake/ Osceola/ Highlands/ Polk Polk/ Highlands/ Osceola Lake/ Orange/ Seminole/ Volusia Jackson/ Gadsden/ Liberty/ Calhoun Hendry Jefferson/ Taylor Okeechobee Leon/ Jefferson/ Wakulla Collier Clay/ Putnam/ Marion Gilchrist/ Volusia/ Marion Hendry/ Glades Osceola/ Indian River	56 486,097 Rem. Acres 24,237 32,717 25,488 11,214 40,634 9,897 7,997 11,025 7,336 66,302 9,693 13,515 48,902	486,097 Cum. Acres² 24,237 56,953 82,441 93,655 134,289 144,186 152,184 163,208 170,545 236,847 246,540 260,055 308,957	Low WP Priority ³ High High High High High High High High
266 277 Rank 1 22 33 44 55 66 77 88 9 9 10 11 11 12 13 14	Millstone Plantation Subtotal: 27 Projects Critical Natural Lands Projects Lake Wales Ridge Ecosystem BA Bombing Range Ridge Wekiva - Ocala Greenway Apalachicola River Panther Glades Wacissa / Aucilla River Sinks Triple Diamond Upper St. Marks River Corridor Belle Meade Etoniah / Cross Florida Greenway Longleaf Pine Ecosystem Caloosahatchee Ecoscape Pine Island Slough Ecosystem Osceola Pine Savannas	Leon 25% of acreage on list County Lake/ Osceola/ Highlands/ Polk Polk/ Highlands/ Osceola Lake/ Orange/ Seminole/ Volusia Jackson/ Gadsden/ Liberty/ Calhoun Hendry Jefferson/ Taylor Okeechobee Leon/ Jefferson/ Wakulla Collier Clay/ Putnam/ Marion Gilchrist/ Volusia/ Marion Hendry/ Glades Osceola/ Indian River Osceola	56 486,097 Rem. Acres 24,237 32,717 25,488 11,214 40,634 9,897 7,997 11,025 7,336 66,302 9,693 13,515 48,902 27,572	486,097 Cum. Acres² 24,237 56,953 82,441 93,655 134,289 144,186 152,184 163,208 170,545 236,847 246,540 260,055 308,957 336,529	Low WP Priority ³ High High High High High High High High
266 277 Rank 1 2 3 3 4 4 5 5 6 6 7 7 8 8 9 9 10 11 11 12 12 13 13 14 14 15 15 16 16 17 17 18 18 18 18 18 18 18 18 18 18 18 18 18	Millstone Plantation Subtotal: 27 Projects Critical Natural Lands Projects Lake Wales Ridge Ecosystem BA Bombing Range Ridge Wekiva - Ocala Greenway Apalachicola River Panther Glades Wacissa / Aucilla River Sinks Triple Diamond Upper St. Marks River Corridor Belle Meade Etoniah / Cross Florida Greenway Longleaf Pine Ecosystem Caloosahatchee Ecoscape Pine Island Slough Ecosystem Osceola Pine Savannas Devil's Garden	Leon 25% of acreage on list County Lake/ Osceola/ Highlands/ Polk Polk/ Highlands/ Osceola Lake/ Orange/ Seminole/ Volusia Jackson/ Gadsden/ Liberty/ Calhoun Hendry Jefferson/ Taylor Okeechobee Leon/ Jefferson/ Wakulla Collier Clay/ Putnam/ Marion Gilchrist/ Volusia/ Marion Hendry/ Glades Osceola/ Indian River Osceola Hendry/ Collier	56 486,097 Rem. Acres 24,237 32,717 25,488 11,214 40,634 9,897 7,997 11,025 7,336 66,302 9,693 13,515 48,902 27,572 82,994	486,097 Cum. Acres² 24,237 56,953 82,441 93,655 134,289 144,186 152,184 163,208 170,545 236,847 246,540 260,055 308,957 336,529 419,523	Low WP Priority ³ High High High High High High High High
266 277 Rank 11 22 33 44 55 66 77 88 89 100 111 112 133 144 155 166	Millstone Plantation Subtotal: 27 Projects Critical Natural Lands Projects Lake Wales Ridge Ecosystem BA Bombing Range Ridge Wekiva - Ocala Greenway Apalachicola River Panther Glades Wacissa / Aucilla River Sinks Triple Diamond Upper St. Marks River Corridor Belle Meade Etoniah / Cross Florida Greenway Longleaf Pine Ecosystem Caloosahatchee Ecoscape Pine Island Slough Ecosystem Osceola Pine Savannas Devil's Garden Twelvemile Slough BA	Leon 25% of acreage on list County Lake/ Osceola/ Highlands/ Polk Polk/ Highlands/ Osceola Lake/ Orange/ Seminole/ Volusia Jackson/ Gadsden/ Liberty/ Calhoun Hendry Jefferson/ Taylor Okeechobee Leon/ Jefferson/ Wakulla Collier Clay/ Putnam/ Marion Gilchrist/ Volusia/ Marion Hendry/ Glades Osceola/ Indian River Osceola Hendry/ Collier Hendry/	56 486,097 Rem. Acres 24,237 32,717 25,488 11,214 40,634 9,897 7,997 11,025 7,336 66,302 9,693 13,515 48,902 27,572 82,994 8,170	486,097 Cum. Acres² 24,237 56,953 82,441 93,655 134,289 144,186 152,184 163,208 170,545 236,847 246,540 260,055 308,957 336,529 419,523 427,694	Low WP Priority ³ High High High High High High High High
266 277 Rank 1 2 3 3 4 4 5 5 6 6 7 7 8 8 9 9 10 11 11 12 13 13 14 14 15 15 16 16 17 17 18 18 18 18 18 18 18 18 18 18 18 18 18	Millstone Plantation Subtotal: 27 Projects Critical Natural Lands Projects Lake Wales Ridge Ecosystem BA Bombing Range Ridge Wekiva - Ocala Greenway Apalachicola River Panther Glades Wacissa / Aucilla River Sinks Triple Diamond Upper St. Marks River Corridor Belle Meade Etoniah / Cross Florida Greenway Longleaf Pine Ecosystem Caloosahatchee Ecoscape Pine Island Slough Ecosystem Osceola Pine Savannas Devil's Garden Twelvemile Slough BA Perdido Pitcher Plant Prairie	Leon 25% of acreage on list County Lake/ Osceola/ Highlands/ Polk Polk/ Highlands/ Osceola Lake/ Orange/ Seminole/ Volusia Jackson/ Gadsden/ Liberty/ Calhoun Hendry Jefferson/ Taylor Okeechobee Leon/ Jefferson/ Wakulla Collier Clay/ Putnam/ Marion Gilchrist/ Volusia/ Marion Hendry/ Glades Osceola/ Indian River Osceola Hendry/ Collier Hendry Escambia	56 486,097 Rem. Acres 24,237 32,717 25,488 11,214 40,634 9,897 7,997 11,025 7,336 66,302 9,693 13,515 48,902 27,572 82,994 8,170 2,412	486,097 Cum. Acres² 24,237 56,953 82,441 93,655 134,289 144,186 152,184 163,208 170,545 236,847 246,540 260,055 308,957 336,529 419,523 427,694 430,105	Low WP Priority ³ High High High High High High High High
266 277 Rank 1 2 3 3 4 4 5 5 6 6 7 7 8 8 9 9 9 10 11 11 12 13 13 14 14 15 15 16 16 16 16 16 16 16 16 16 16 16 16 16	Millstone Plantation Subtotal: 27 Projects Critical Natural Lands Projects Lake Wales Ridge Ecosystem BA Bombing Range Ridge Wekiva - Ocala Greenway Apalachicola River Panther Glades Wacissa / Aucilla River Sinks Triple Diamond Upper St. Marks River Corridor Belle Meade Etoniah / Cross Florida Greenway Longleaf Pine Ecosystem Caloosahatchee Ecoscape Pine Island Slough Ecosystem Osceola Pine Savannas Devil's Garden Twelvemile Slough BA Perdido Pitcher Plant Prairie Camp Blanding - Raiford Greenway	Leon 25% of acreage on list County Lake/ Osceola/ Highlands/ Polk Polk/ Highlands/ Osceola Lake/ Orange/ Seminole/ Volusia Jackson/ Gadsden/ Liberty/ Calhoun Hendry Jefferson/ Taylor Okeechobee Leon/ Jefferson/ Wakulla Collier Clay/ Putnam/ Marion Gilchrist/ Volusia/ Marion Hendry/ Glades Osceola/ Indian River Osceola Hendry/ Collier Hendry Escambia Baker/ Bradford/ Clay/ Union	56 486,097 Rem. Acres 24,237 32,717 25,488 11,214 40,634 9,897 7,997 11,025 7,336 66,302 9,693 13,515 48,902 27,572 82,994 8,170 2,412 33,973	486,097 Cum. Acres² 24,237 56,953 82,441 93,655 134,289 144,186 152,184 163,208 170,545 236,847 246,540 260,055 308,957 336,529 419,523 427,694 430,105 464,078	Low WP Priority ³ High High High High High High High High
266 277 Rank 1 2 3 3 4 4 5 5 6 6 7 7 8 8 9 9 10 11 11 12 13 14 15 15 16 16 16 17 16 17 16 17 16 17 16 17 16 17 16 17 16 17 16 17 16 17 16 17 16 17 16 17 16 17 16 17 16 17 16 17 16 17 16 17 17 17 17 17 17 17 17 17 17 17 17 17	Millstone Plantation Subtotal: 27 Projects Critical Natural Lands Projects Lake Wales Ridge Ecosystem BA Bombing Range Ridge Wekiva - Ocala Greenway Apalachicola River Panther Glades Wacissa / Aucilla River Sinks Triple Diamond Upper St. Marks River Corridor Belle Meade Etoniah / Cross Florida Greenway Longleaf Pine Ecosystem Caloosahatchee Ecoscape Pine Island Slough Ecosystem Osceola Pine Savannas Devil's Garden Twelvemile Slough BA Perdido Pitcher Plant Prairie Camp Blanding - Raiford Greenway Half Circle L Ranch	Leon 25% of acreage on list County Lake/ Osceola/ Highlands/ Polk Polk/ Highlands/ Osceola Lake/ Orange/ Seminole/ Volusia Jackson/ Gadsden/ Liberty/ Calhoun Hendry Jefferson/ Taylor Okeechobee Leon/ Jefferson/ Wakulla Collier Clay/ Putnam/ Marion Gilchrist/ Volusia/ Marion Hendry/ Glades Osceola/ Indian River Osceola Hendry/ Collier Hendry Escambia Baker/ Bradford/ Clay/ Union Hendry/ Collier	56 486,097 Rem. Acres 24,237 32,717 25,488 11,214 40,634 9,897 7,997 11,025 7,336 66,302 9,693 13,515 48,902 27,572 82,994 8,170 2,412 33,973 11,176	486,097 Cum. Acres² 24,237 56,953 82,441 93,655 134,289 144,186 152,184 163,208 170,545 236,847 246,540 260,055 308,957 336,529 419,523 427,694 430,105 464,078 475,254	Low WP Priority³ High High High High High High High High
266 277 Rank 1 2 3 3 4 4 5 5 6 6 7 7 8 8 9 9 10 11 11 12 13 13 14 15 15 16 16 16 17 17 18 18 18 18 18 18 18 18 18 18 18 18 18	Millstone Plantation Subtotal: 27 Projects Critical Natural Lands Projects Lake Wales Ridge Ecosystem BA Bombing Range Ridge Wekiva - Ocala Greenway Apalachicola River Panther Glades Wacissa / Aucilla River Sinks Triple Diamond Upper St. Marks River Corridor Belle Meade Etoniah / Cross Florida Greenway Longleaf Pine Ecosystem Caloosahatchee Ecoscape Pine Island Slough Ecosystem Osceola Pine Savannas Devil's Garden Twelvemile Slough BA Perdido Pitcher Plant Prairie Camp Blanding - Raiford Greenway Half Circle L Ranch Kissimmee - St. Johns River Connector	Leon 25% of acreage on list County Lake/ Osceola/ Highlands/ Polk Polk/ Highlands/ Osceola Lake/ Orange/ Seminole/ Volusia Jackson/ Gadsden/ Liberty/ Calhoun Hendry Jefferson/ Taylor Okeechobee Leon/ Jefferson/ Wakulla Collier Clay/ Putnam/ Marion Gilchrist/ Volusia/ Marion Hendry/ Glades Osceola/ Indian River Osceola Hendry/ Collier Hendry Escambia Baker/ Bradford/ Clay/ Union Hendry/ Collier Okeechobee/ Indian River	56 486,097 Rem. Acres 24,237 32,717 25,488 11,214 40,634 9,897 7,997 11,025 7,336 66,302 9,693 13,515 48,902 27,572 82,994 8,170 2,412 33,973 11,176 34,589	486,097 Cum. Acres² 24,237 56,953 82,441 93,655 134,289 144,186 152,184 163,208 170,545 236,847 246,540 260,055 308,957 336,529 419,523 427,694 430,105 464,078 475,254 509,843	Low WP Priority³ High High High High High High High High
266 277 Rank 1 2 3 3 4 4 5 5 6 6 6 7 7 8 8 9 9 9 10 11 11 12 13 13 14 14 15 15 16 16 16 17 16 17 16 17 16 17 17 18 18 18 18 18 18 18 18 18 18 18 18 18	Millstone Plantation Subtotal: 27 Projects Critical Natural Lands Projects Lake Wales Ridge Ecosystem BA Bombing Range Ridge Wekiva - Ocala Greenway Apalachicola River Panther Glades Wacissa / Aucilla River Sinks Triple Diamond Upper St. Marks River Corridor Belle Meade Etoniah / Cross Florida Greenway Angleaf Pine Ecosystem Caloosahatchee Ecoscape Pine Island Slough Ecosystem Osceola Pine Savannas Devil's Garden Twelvemile Slough BA Perdido Pitcher Plant Prairie Camp Blanding - Raiford Greenway Half Circle L Ranch Kissimmee - St. Johns River Connector Bear Creek Forest	Leon 25% of acreage on list County Lake/ Osceola/ Highlands/ Polk Polk/ Highlands/ Osceola Lake/ Orange/ Seminole/ Volusia Jackson/ Gadsden/ Liberty/ Calhoun Hendry Jefferson/ Taylor Okeechobee Leon/ Jefferson/ Wakulla Collier Clay/ Putnam/ Marion Gilchrist/ Volusia/ Marion Hendry/ Glades Osceola/ Indian River Osceola Hendry/ Collier Hendry Escambia Baker/ Bradford/ Clay/ Union Hendry/ Collier Okeechobee/ Indian River Okeechobee/ Indian River Bay/ Calhoun/ Gulf	56 486,097 Rem. Acres 24,237 32,717 25,488 11,214 40,634 9,897 7,997 11,025 7,336 66,302 9,693 13,515 48,902 27,572 82,994 8,170 2,412 33,973 11,176 34,589 100,424	486,097 Cum. Acres² 24,237 56,953 82,441 93,655 134,289 144,186 152,184 163,208 170,545 236,847 246,540 260,055 308,957 336,529 419,523 427,694 430,105 464,078 475,254 509,843 610,267	Low WP Priority³ High High High High High High High High
266 277 Rank 1 2 3 3 4 4 5 5 6 6 6 7 7 8 8 9 9 9 10 11 11 12 13 13 14 14 15 15 16 16 16 17 17 18 18 18 18 18 18 18 18 18 18 18 18 18	Millstone Plantation Subtotal: 27 Projects Critical Natural Lands Projects Lake Wales Ridge Ecosystem BA Bombing Range Ridge Wekiva - Ocala Greenway Apalachicola River Panther Glades Wacissa / Aucilla River Sinks Triple Diamond Upper St. Marks River Corridor Belle Meade Etoniah / Cross Florida Greenway Alengleaf Pine Ecosystem Caloosahatchee Ecoscape Pine Island Slough Ecosystem Osceola Pine Savannas Devil's Garden Twelvemile Slough BA Perdido Pitcher Plant Prairie Camp Blanding - Raiford Greenway Half Circle L Ranch Kissimmee - St. Johns River Connector Bear Creek Forest Bear Hammock	Leon 25% of acreage on list County 1 Lake/ Osceola/ Highlands/ Polk Polk/ Highlands/ Osceola Lake/ Orange/ Seminole/ Volusia Jackson/ Gadsden/ Liberty/ Calhoun Hendry Jefferson/ Taylor Okeechobee Leon/ Jefferson/ Wakulla Collier Clay/ Putnam/ Marion Gilchrist/ Volusia/ Marion Hendry/ Glades Osceola/ Indian River Osceola Hendry/ Collier Hendry Escambia Baker/ Bradford/ Clay/ Union Hendry/ Collier Okeechobee/ Indian River Bay/ Calhoun/ Gulf Marion	56 486,097 Rem. Acres 24,237 32,717 25,488 11,214 40,634 9,897 7,997 11,025 7,336 66,302 9,693 13,515 48,902 27,572 82,994 8,170 2,412 33,973 11,176 34,589 100,424 4,680	486,097 Cum. Acres² 24,237 56,953 82,441 93,655 134,289 144,186 152,184 163,208 170,545 236,847 246,540 260,055 308,957 336,529 419,523 427,694 430,105 464,078 475,254 509,843 610,267 614,947	Low WP Priority³ High High High High High High High High
266 277 Rank 1 2 3 3 4 4 5 5 6 6 6 6 7 7 8 8 9 9 9 10 11 11 12 13 13 14 14 15 15 16 16 16 17 17 18 18 18 18 18 18 18 18 18 18 18 18 18	Millstone Plantation Subtotal: 27 Projects Critical Natural Lands Projects Lake Wales Ridge Ecosystem BA Bombing Range Ridge Wekiva - Ocala Greenway Apalachicola River Panther Glades Wacissa / Aucilla River Sinks Triple Diamond Upper St. Marks River Corridor Belle Meade Etoniah / Cross Florida Greenway Alengleaf Pine Ecosystem Caloosahatchee Ecoscape Pine Island Slough Ecosystem Osceola Pine Savannas Devil's Garden Twelvemile Slough BA Perdido Pitcher Plant Prairie Camp Blanding - Raiford Greenway Half Circle L Ranch Kissimmee - St. Johns River Connector Bear Creek Forest Bear Hammock South Goethe	Leon 25% of acreage on list County 1 Lake/ Osceola/ Highlands/ Polk Polk/ Highlands/ Osceola Lake/ Orange/ Seminole/ Volusia Jackson/ Gadsden/ Liberty/ Calhoun Hendry Jefferson/ Taylor Okeechobee Leon/ Jefferson/ Wakulla Collier Clay/ Putnam/ Marion Gilchrist/ Volusia/ Marion Hendry/ Glades Osceola/ Indian River Osceola Hendry/ Collier Hendry Escambia Baker/ Bradford/ Clay/ Union Hendry/ Collier Okeechobee/ Indian River Bay/ Calhoun/ Gulf Marion Marion/ Levy	56 486,097 Rem. Acres 24,237 32,717 25,488 11,214 40,634 9,897 7,997 11,025 7,336 66,302 9,693 13,515 48,902 27,572 82,994 8,170 2,412 33,973 11,176 34,589 100,424 4,680 11,651	486,097 Cum. Acres² 24,237 56,953 82,441 93,655 134,289 144,186 152,184 163,208 170,545 236,847 246,540 260,055 308,957 336,529 419,523 427,694 430,105 464,078 475,254 509,843 610,267 614,947 626,598	Low WP Priority³ High High High High High High High High
266 277 Rank 1 2233 4455 56677 8899 100111 112213 13314 14415 15616 17718 1892 2002 21122 2232 244	Millstone Plantation Subtotal: 27 Projects Critical Natural Lands Projects Lake Wales Ridge Ecosystem BA Bombing Range Ridge Wekiva - Ocala Greenway Apalachicola River Panther Glades Wacissa / Aucilla River Sinks Triple Diamond Upper St. Marks River Corridor Belle Meade Etoniah / Cross Florida Greenway Alengleaf Pine Ecosystem Caloosahatchee Ecoscape Pine Island Slough Ecosystem Osceola Pine Savannas Devil's Garden Twelvemile Slough BA Perdido Pitcher Plant Prairie Camp Blanding - Raiford Greenway Half Circle L Ranch Kissimmee - St. Johns River Connector Bear Creek Forest Bear Hammock	Leon 25% of acreage on list County 1 Lake/ Osceola/ Highlands/ Polk Polk/ Highlands/ Osceola Lake/ Orange/ Seminole/ Volusia Jackson/ Gadsden/ Liberty/ Calhoun Hendry Jefferson/ Taylor Okeechobee Leon/ Jefferson/ Wakulla Collier Clay/ Putnam/ Marion Gilchrist/ Volusia/ Marion Hendry/ Glades Osceola/ Indian River Osceola Hendry/ Collier Hendry Escambia Baker/ Bradford/ Clay/ Union Hendry/ Collier Okeechobee/ Indian River Bay/ Calhoun/ Gulf Marion	56 486,097 Rem. Acres 24,237 32,717 25,488 11,214 40,634 9,897 7,997 11,025 7,336 66,302 9,693 13,515 48,902 27,572 82,994 8,170 2,412 33,973 11,176 34,589 100,424 4,680	486,097 Cum. Acres² 24,237 56,953 82,441 93,655 134,289 144,186 152,184 163,208 170,545 236,847 246,540 260,055 308,957 336,529 419,523 427,694 430,105 464,078 475,254 509,843 610,267 614,947	Low WP Priority³ High High High High High High High High

27	San Pedro Bay	Madison/ Taylor	44,998	747,501	Low
28	Southeastern Bat Maternity Caves	Jackson/ Alachua/ Marion/ Citrus/ Sumter	591	748,091	Low
29	Shoal River Buffer	Okaloosa	2,095	750,186	Low
30	Upper Shoal River	Walton	12,027	762,213	Low
31	Hixtown Swamp	Madison	22,429	784,642	Low
32	Ichetucknee Trace	Columbia	1,887	786,529	Low
	Subtotal: 32 Projects	786,529			
	TOTAL ACRES OF ALL PROJECTS		1,946,536		

¹ Counties with no remaining acreage to acquire in a project not listed here – see project summaries for counties in where acquisitions completed.

High/Med = Portion of project in High Priority Group & portion in Medium Priority Group Med/Low = Portion of project in Medium Priority Group & portion in Low Priority Group

NP = New Project added to list.

BA = Boundary Amended. RP = Redesigned Project.

High Priority Group = top 1/3 acreage within each Category

Medium Priority Group = middle 1/3 acreage within each Category

Low Priority Group = bottom 1/3 acreage within each Category

² Cumulative acres used to calculate in which Priority Group of the Acquisition Work Plan each project will qualify.

³ Work Plan Priority Groups pursuant to Rule 18-24.006(6):